

forbairt bhóthair bheartaithe arb é a bheidh inti:

eile, i gceist leo:



FOIRM FÓGRA ATÁ LE FOILSIÚ DE BHUN ALT 51(3)(a) D'ACHT NA mBÓITHRE, 1993 (ARNA LEASÚ), I nDÁIL LE

hIARRATAS AR FHORBAIRT BHÓTHAIR BHEARTAITHE A CHEADÚ AGUS LE TUARASCÁIL AR MHEASÚNACHT

TIONCHAIR TIMPEALLACHTA AGUS RÁITEAS TIONCHAIR NATURA A THÍOLACADH.

AN SCÉIM CROÍCHONAIR BUS

Ó BHAILE BHLAINSÉIR GO LÁR NA CATHRACH

Rinne an tÚdarás Náisiúnta Iompair iarratas faoi alt 51(2) d'Acht na mBóithre, 1993 (arna leasú), chuig an mBord Pleanála ('an Bord') ar cheadú i ndáil le

Maidir le tógáil na Scéime Croíchonair Bus ó Bhaile Bhlainséir go Lár na Cathrach, ar scéim í atá thart ar 10.9 km ar fad ar an iomlán, tosaíonn sí ag

sliosbhóthar Acomhal 3 (Baile Bhlainséir/Mullach Eadrad) ó dheas ón N3 agus leanann sí ar aghaidh feadh Bhóthar Bhaile Bhlainséir Theas/an R121 isteach

in Ionad Siopadóireachta Bhaile Bhlainséir. Ó láthair ceann turais nua siar ó thuaidh ó Ionad Siopadóireachta Bhaile Bhlainséir, leanann an Scéim bealach

isteach ar Bhóthar na hUaimhe/an N3 trí acomhal Bhóthar Snugborough, agus leanann sí an N3 agus Bóthar na hUaimhe chomh fada leis an acomhal le

Seanbhóthar na Cabraí, agus leanann sí bealach ansin feadh Sheanbhóthar na Cabraí, Shráid na Prúise, Shráid an Mhainéir agus Bhóthar na gCloch go dtí

an t-acomhal le Sráid an Rí Thuaidh. Leanann an Chroíchonair Bus bealach ansin feadh Phlás Blackhall chomh fada leis an acomhal le Cé Ellis. Ag an

acomhal idir Bóthar na gCloch agus Sráid Brunswick Thuaidh, leanfaidh rothaithe bealach feadh Shráid Brunswick Thuaidh, Lána Sheoirse agus Shráid na

Banríona chomh fada leis an acomhal le Cé Ellis/Cé Árann, a bhfuil gach ceann díobh lonnaithe i gContae Bhaile Átha Cliath agus laistigh de limistéar

riaracháin Chomhairle Cathrach Bhaile Átha Cliath nó de limistéar riaracháin Chomhairle Contae Fhine Gall, a bhfuil na nithe seo a leanas, i measc nithe

• Saoráidí nua/athchóirithe do choisithe agus cosáin nua/athchóirithe a sholáthar feadh na scéime, agus oibreacha coimhdeacha gaolmhara a sholáthar;



An Bord Pleanála

64 Sráid Maoilbhríde

Baile Átha Cliath 1

D01 V902

Rialtas na hÉireann Government of Ireland

Tionscadal Éireann Project Ireland 2040

303 653.

di, a cheadú.

Féadfaidh duine bailíocht aon chinnidh ón mBord ar fhorbairt bhóthair bheartaithe a cheistiú trí bhíthin iarratas a dhéanamh ar athbhreithniú breithiúnach faoi Rialacha na nUaschúirteanna (agus go háirithe Ordú 84 de Rialacha na nUaschúirteanna atá in I.R. Uimh. 15 de 1986, arna leasú) agus de réir ailt 50, 50A agus 50B den Acht um Pleanáil agus Forbairt, 2000 (arna leasú).

Arna dhátú an 30ú lá seo de Mheitheamh 2022.

Stadanna bus láithreacha a athchumrú, a fhágfaidh go mbeidh 57 saoráid stad bus nua ann;
Cómhalartú Bus nua a sholáthar, arb é a bheidh ann ná sé bhá bordála agus sé bhá tuirlingthe;
Oibreacha Ríochta Poiblí, lena n-áirítear tírdhreachú, cur, troscán sráide, soilsiú sráide, ballaí coinneála, ballaí teorann agus bearta draenála uirbí
inbhuanaithe;
Oibreacha talún a bhaineann le bóithre, lena n-áirítear ábhar do-ghlactha a thochailt, ábhar a allmhairiú agus ábhair a stóráil go sealadach;
Pábháil bhóthair, comharthaíocht, líneáil agus oibreacha coimhdeacha a sholáthar;
Geataí, fálta agus oibreacha cóireála teorann a sholáthar;
Bonneagar draenála nua agus claonta a sholáthar;
Fóntais agus seirbhísí a chlaonadh, lena n-áirítear oibreacha coimhdeacha gaolmhara; agus

• Oibreacha cóiríochta a thógáil, lena n-áirítear oibreacha cóireála teorann agus oibreacha coimhdeacha grádaithe agus tírdhreachaithe;

mar aon leis na hoibreacha coimhdeacha agus iarmhartacha uile a bhaineann leo sin.

• 21.2 km (déthreo) de bhonneagar tosaíochta bus agus de bhainistíocht tráchta;

• 41 uasghrádú acomhail agus oibreacha coimhdeacha gaolmhara a sholáthar;

• 32 cheann nua/athchóirithe de shaoráidí taobhiontrála tábla ardaithe a sholáthar;

• 17.1 km (san iomlán sa dá threo) de bhonneagar rothaíochta agus de shaoráidí rothaíochta;

Léirítear ar an léarscáil a ghabhann leis seo suíomh na forbartha bóthair beartaithe. I ndáil leis an bhforbairt bhóthair bheartaithe, rinne an tÚdarás Náisiúnta Iompair an Tuarascáil ar Mheasúnacht Tionchair Timpeallachta a thíolacadh don Bhord, ar tuarascáil í a ullmhaíodh de réir alt 50 d'Acht na mBóithre, 1993 (arna leasú), agus de réir Threoir 2011/92/AE ó Pharlaimint na hEorpa agus ón gComhairle an 13 Nollaig 2011 maidir le measúnacht a dhéanamh ar éifeachtaí tionscadal poiblí agus príobháideach áirithe ar an gcomhshaol arna leasú le Treoir 2014/52/AE ó Pharlaimint na hEorpa agus ón gComhairle an 16 Aibreán 2014.

Ullmhaíodh Ráiteas Tionchair Natura freisin agus tíolacadh don Bhord é i ndáil leis an bhforbairt bhóthair bheartaithe faoi Chuid XAB den Acht um Pleanáil agus Forbairt, 2000 (arna leasú).

Féadfar cóip de dhoiciméid an iarratais, den Tuarascáil ar Mheasúnacht Tionchair Timpeallachta agus den Ráiteas Tionchair Natura a iniúchadh ag na suíomhanna seo a leanas ar laethanta oibre idir 9:15am agus 5:30pm ón Máirt an 5 Iúil go dtí an Mháirt an 30 Lúnasa 2022.

An tÚdarás Náisiúnta Iompair	
Dún Scéine	
Lána Fhearchair	
Baile Átha Cliath 2	
D02 WT20	

Féadfar cóip den Tuarascáil ar Mheasúnacht Tionchair Timpeallachta (EIAR) (nó cuid/codanna di) agus/nó den Ráiteas Tionchair Natura (NIS) a cheannach ón Údarás Náisiúnta Iompair ach na táillí seo a leanas a íoc:

Imleabhar 1 den EIAR	Achoimre Neamhtheicniúil	€15
Imleabhar 2 den EIAR	An Príomhthéacs	€150
Imleabhar 3 den EIAR	Figiúirí EIAR	€200
Imleabhar 4 den EIAR	Aguisíní EIAR	€150
NIS	Ráiteas Tionchair Natura	€90
ón Máirt an 5 Iúil go dtí an Mha	áirt an 30 Lúnasa 2022.	

Féadfar iarrataí ceannaigh den sórt sin a sheoladh chuig An tÚdarás Náisiúnta Iompair, Dún Scéine, Lána Fhearchair, Baile Átha Cliath 2, D02 WT20, nó chuig info@busconnects.ie nó féadfar iad a dhéanamh ach glao a chur ar 1800

Féadfar cóip de dhoiciméid an iarratais den EIAR agus den NIS a iniúchadh agus a íoslódáil saor in aisce ar an suíomh Gréasáin de chuid an Údaráis Náisiúnta Iompair don Scéim Croíchonair Bus ó Bhaile Bhlainséir go Lár na Cathrach ag:

www.blanchardstownscheme.ie

I ndáil le hiarratas ar cheadú faoi alt 51 d'Acht na mBóithre, 1993 (arna leasú), féadfaidh an Bord, le hordú, an fhorbairt bhóthair bheartaithe a cheadú, fara nó d'éagmais modhnuithe, nó féadfaidh sé diúltú forbairt den sórt sin, nó aon chuid

Féadfar aighneachtaí/tuairimí maidir leo seo a dhéanamh i scríbhinn chuig an mBord ag An Bord Pleanála (Rannóg Bonneagair Straitéisigh), 64 Sráid Maoilbhríde, Baile Átha Cliath 1, D01 V902:

- na héifeachtaí is dóigh a bheidh ag an bhforbairt bhóthair bheartaithe ar an gcomhshaol, má dhéantar í;
- impleachtaí na forbartha bóthair beartaithe, má dhéantar í, do phleanáil chuí agus forbairt inchothaithe sa limistéar ina mbeartaítear an fhorbairt bhóthair bheartaithe a shuíomh; agus
- na héifeachtaí suntasacha is dóigh a bheidh ag an bhforbairt bhóthair bheartaithe ar láithreán Eorpach
- idir an Mháirt an 5 Iúil agus an Mháirt an 30 Lúnasa 2022

Ní foláir táille €50 a bheith ag gabháil le haon aighneachtaí/tuairimí agus ní foláir iad a bheith faighte ag an mBord tráth nach déanaí ná 5.30pm an 30 Lúnasa 2022. Ní bheidh feidhm ag an táille sin maidir le comhlachtaí forordaithe áirithe, lena n-áirítear iad sin atá sonraithe in alt 51(3)(b) d'Acht na mBóithre, 1993 (arna leasú), ná maidir le húinéirí talún agus daoine eile a bhfuil leas dlíthiúil acu i dtalamh agus atá ag agóid i gcoinne fáil éigeantach talún a bhfuil leas den sórt sin acu ann i gcás fála éigeantaí.

Féadfar aighneachtaí/tuairimí a dhéanamh ar shuíomh Gréasáin an Bhoird Pleanála freisin ag an seoladh seo a leanas:

https://www.pleanala.ie/en-ie/observations.

Ba cheart aon cheisteanna a bhaineann leis an bpróiseas iarratais a chur ar an Rannóg um Fhorbairt Bonneagair Straitéisigh de chuid an Bhoird Pleanála (Teil. 01-8588100).

Féadfar faisnéis phraiticiúil faoin sásra athbhreithnithe a rochtain faoin gceannteideal seo: "Fógraí Dlí – Fógra maidir le hAthbhreithniú Breithiúnach" ar shuíomh Gréasáin an Bhoird Pleanála ag www.pleanala.ie. Tá an fhaisnéis sin ar fáil freisin ar shuíomh Gréasáin na Seirbhíse um Fhaisnéis do Shaoránaigh ag www.citizensinformation.ie

Aidan Gallagher

Ceann Bhonneagar BusConnects Bhaile Átha Cliath An tÚdarás Náisiúnta Iompair









Rialtas na hÉireann Government of Ireland

Tionscadal Éireann Project Ireland 2040

FORM OF NOTICE TO BE PUBLISHED PURSUANT TO SECTION 51(3)(a) OF THE ROADS ACT 1993 (AS AMENDED) IN RELATION TO AN APPLICATION FOR APPROVAL OF A PROPOSED ROAD DEVELOPMENT AND THE SUBMISSION OF AN ENVIRONMENTAL IMPACT ASSESSMENT REPORT AND A NATURA IMPACT STATEMENT.

BLANCHARDSTOWN TO CITY CENTRE CORE BUS CORRIDOR SCHEME

The National Transport Authority (NTA) has applied under section 51(2) of the Roads Act 1993 (as amended) to An Bord Pleanála ('the Board') for approval in relation to a proposed road development consisting of:

The construction of the Blanchardstown to City Centre Core Bus Corridor Scheme which has an overall length of approximately 10.9 km, and commences at Junction 3 (Blanchardstown / Mulhuddart) southbound off-slip from the N3 and proceeds along the R121 Blanchardstown Road South into the Blanchardstown Shopping Centre. From a new terminus to the north-west of Blanchardstown Shopping Centre, the Scheme is routed onto the N3 Navan Road via the Snugborough Road junction and follows the N3 and Navan Road as far as the junction with the Old Cabra Road, then routed along the Old Cabra Road, Prussia Street, Manor Street and Stoneybatter to the junction with King Street North. The Core Bus Corridor is then routed via Blackhall Place as far as the junction with Ellis Quay. At the Stoneybatter / Brunswick Street North junction, cyclists are routed along Brunswick Street North, George's Lane and Queen Street as far as the junction with Ellis Quay / Arran Quay, all in the County of Dublin and within the Dublin City Council (DCC) and Fingal County Council (FCC) administrative areas, comprising inter alia:

- 21.2 km (two-way) of bus priority infrastructure and traffic management;
- 17.1 km (total both directions) of cycling infrastructure and facilities;
- Provision of new/refurbished pedestrian facilities and footpaths along the scheme and associated ancillary works;
- Provision of 41 junction upgrades and associated ancillary works;
- Provision of 32 new/refurbished raised table side entry facilities:
- Reconfiguration of existing bus stops resulting in 57 number new bus stop facilities;
- Provision of a new Bus Interchange consisting of 6 boarding bays and 6 drop-off bays;
- Public Realm works including landscaping, planting, street furniture, street lighting, retaining walls, boundary walls and sustainable urban drainage (SUDs) measures;
- Roads associated earthworks including excavation of unacceptable material, importation of material, temporary storage of materials;
- Provision of road pavement, signing, lining and ancillary works;
- Provision of gates, fencing and boundary treatment works;
- Provision of new and diverted drainage infrastructure;
- Diversion of utilities and services including associated ancillary works; and
- Construction of accommodation works including boundary treatment and ancillary grading and landscaping works;

together with all ancillary and consequential works associated therewith.

The location of the proposed road development is illustrated in the accompanying map. The NTA has submitted to the Board the Environmental Impact Assessment Report prepared in accordance with Section 50 of the Roads Act 1993 (as amended) and Directive 2011/92/EU of the European Parliament and of the Council of 13 December 2011 on the assessment of the effects of certain public and private projects on the environment as amended by Directive 2014/52/EU of the European Parliament and of the Council of 16 April 2014 in respect of the proposed road development.

A Natura Impact Statement has also been prepared and has been submitted to the Board in respect of the proposed road development under Part XAB of the Planning and Development Act 2000 (as amended).

A copy of the application documentation, Environmental Impact Assessment Report and the Natura Impact Statement may be inspected at the following locations on working days between the hours of 9:15am and 5:30pm from Tuesday 5th July to Tuesday 30th August 2022.

National Transport Authority	An Bord Pleanála
Dún Scéine	64 Marlborough Street
Harcourt Lane	Dublin 1
Dublin 2	D01 V902
D02 WT20	

A copy of Environmental Impact Assessment Report (EIAR) (or part(s) thereof) and/ or the Natura Impact Statement (NIS) may be purchased from the National Transport Authority on payment of the following fees:

EIAR Volume 1	Non-Technical Summary	€15
EIAR Volume 2	Main Text	€150
EIAR Volume 3	EIAR Figures	€200
EIAR Volume 4	EIAR Appendices	€150
NIS	Natura Impact Statement	€90

from Tuesday 5th July to Tuesday 30th August 2022.

A copy of the application documentation, EIAR and NIS may be inspected and downloaded free of charge at the National Transport Authority website for the Blanchardstown to City Centre Core Bus Corridor Scheme at: www.blanchardstownscheme.ie

The Board may, in relation to an application for approval under section 51 of the Roads Act 1993 (as amended), by order, approve the proposed road development with or without modifications or it may refuse such development or any part thereof.

Submissions/observations may be made in writing to the Board at An Bord Pleanála (Strategic Infrastructure Division), 64 Marlborough Street, Dublin 1, D01 V902 in relation to:

between Tuesday 5th July and Tuesday 30th August 2022

Any submissions/observations must be accompanied by a fee of €50 and must be received by the Board not later than 5.30 p.m. on the 30th August 2022. This fee will not apply to certain prescribed bodies including those specified in section 51(3)(b) of the Roads Act 1993 (as amended) or to landowners and others with a legal interest in land who are objecting to compulsory acquisition of land in which they have such an interest in a compulsory acquisition case.

8588100).

A person may question the validity of any decision by the Board on a proposed road development by way of an application for judicial review under the Rules of the Superior Courts (and in particular Order 84 of the Rules of the Superior Courts contained in S.I. No. 15 of 1986 as amended) and in accordance with sections 50, 50A and 50B of the Planning and Development Act 2000 (as amended).

Dated this 30th day of June 2022.

Such purchase requests may be sent to National Transport Authority, Dún Scéine, Harcourt Lane, Dublin 2, D02 WT20 or info@busconnects.ie or by calling 1800 303 653.

- the likely effects on the environment of the proposed road development, if carried out;
- the implications of the proposed road development, if carried out, for proper planning and sustainable development in the area in which it is proposed to situate the proposed road development; and
- the likely significant effects of the proposed road development on a European site

Submissions/observations can also be made on the An Bord Pleanála website at the following address:

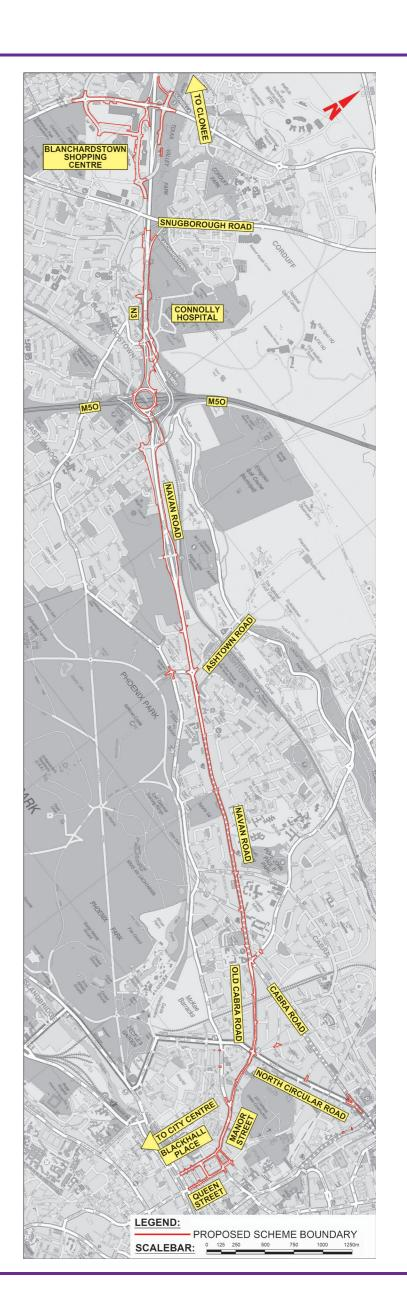
https://www.pleanala.ie/en-ie/observations.

Any enquiries relating to the application process should be directed to the Strategic Infrastructure Development Section of An Bord Pleanála (Tel. 01-

Practical information on the review mechanism can be accessed under the heading: "Legal Notices - Judicial Review Notice" on An Bord Pleanála website www.pleanala.ie. This information is also available on the Citizens Information Service website <u>www.citizensinformation.ie</u>.

Aidan Gallagher

Head of BusConnects Dublin Infrastructure National Transport Authority









Rialtas na hÉireann Government of Ireland

Tionscadal Éireann Project Ireland 2040

FOIRM FÓGRA FAOI ORDÚ CEANNAIGH ÉIGEANTAIGH FAOI ALT 76 D'ACHT NA dTITHE, 1966, AGUS FAOIN TRÍÚ SCEIDEAL A GHABHANN LEIS, ARNA LEATHNÚ LE hALT 10 DEN ACHT RIALTAIS ÁITIÚIL (UIMH. 2), 1960, ATÁ LE FOILSIÚ DE RÉIR AIRTEAGAL 4(a) DEN TRÍÚ SCEIDEAL A GHABHANN LE hACHT NA dTITHE, 1966, ARNA LEASÚ LEIS AN ACHT UM PLEANÁIL AGUS FORBAIRT, 2000 (ARNA LEASÚ), AGUS FAOI ALT 213 DEN ACHT UM PLEANÁIL AGUS FORBAIRT, 2000 (ARNA LEASÚ), FAOI ALT 184 DEN ACHT RIALTAIS ÁITIÚIL, 2001, AGUS FAOI ALT 44 DEN ACHT UM ÚDARÁS IOMPAIR BHAILE ÁTHA CLIATH 2008 (ARNA LEASÚ).

FORM OF NOTICE OF A COMPULSORY PURCHASE ORDER UNDER SECTION 76 OF AND THE THIRD SCHEDULE TO THE HOUSING ACT 1966 AS EXTENDED BY SECTION 10 OF THE LOCAL GOVERNMENT (NO. 2) ACT 1960 TO BE PUBLISHED IN ACCORDANCE WITH ARTICLE 4(a) OF THE THIRD SCHEDULE TO THE HOUSING ACT, 1966. AS AMENDED BY THE PLANNING AND DEVELOPMENT ACT 2000 (AS AMENDED). AND UNDER SECTION 213 OF THE PLANNING AND DEVELOPMENT ACT, 2000 (AS AMENDED), SECTION 184 OF THE LOCAL GOVERNMENT ACT 2001 AND SECTION 44 OF THE DUBLIN TRANSPORT AUTHORITY ACT 2008 (AS AMENDED).

FÁIL ÉIGEANTACH TALÚN / COMPULSORY ACQUISITION OF LAND

"ORDÚ CEANNAIGH ÉIGEANTAIGH NA **SCÉIME CROÍCHONAIR BUS** Ó BHAILE BHLAINSÉIR GO LÁR NA CATHRACH, 2022"

I bhfeidhmiú na gcumhachtaí a thugtar dó le halt 76 d'Acht na dTithe, The National Transport Authority (hereinafter referred to as the 1966, agus leis an Tríú Sceideal a ghabhann leis, arna leathnú le halt 10 "NTA") in exercise of the powers conferred upon them by Section 76 of den Acht Rialtais Áitiúil (Uimh. 2), 1960, arna ionadú le halt 86 d'Acht na dTithe, 1966, arna leasú le halt 6 d'Acht na mBóithre, 1993, agus leis Section 10 of the Local Government (No. 2) Act, 1960 as substituted by an Dara Sceideal a ghabhann leis, agus arna leasú leis an Acht um Pleanáil Section 86 of the Housing Act, 1966 as amended by Section 6 and the agus Forbairt, 2000 (arna leasú), le halt 184 den Acht Rialtais Áitiúil, Second Schedule to the Roads Act, 1993 and as amended by the 2001, agus le halt 44 den Acht um Údarás Iompair Bhaile Átha Cliath 2008 (arna leasú), rinne an tÚdarás Náisiúnta Iompair (dá ngairtear an Local Government Act 2001 and Section 44 of the Dublin Transport "tÚdarás" anseo ina dhiaidh seo) ordú a bhfuil an teideal sin thuas air Authority Act 2008 (as amended), have made an order entitled as above agus atá le tíolacadh don Bhord Pleanála lena dheimhniú.

Má dheimhnítear é, údarófar leis an ordú don Údarás an talamh agus/nó If confirmed, the order will authorise the NTA to acquire compulsorily na cearta a thuairiscítear i gCuid I, i gCuid II agus i gCuid IV (Roinn A) the land and/or rights described in Part I, Part II and Part IV (Section A) den Sceideal a ghabhann leis seo a fháil go héigeantach chun an Scéim of the Schedule hereto for the purposes of construction of the Croíchonair Bus ó Bhaile Bhlainséir go Lár na Cathrach a thógáil chun Blanchardstown to City Centre Core Bus Corridor Scheme for the an t-iompar poiblí a éascú, mar aon leis na hoibreacha coimhdeacha agus purposes of facilitating public transport, and together with all ancillary iarmhartacha uile a bhaineann leo sin. Tá an scéim thart ar 10.9 km ar and consequential works associated therewith. The scheme has an fad ar an iomlán, tosaíonn sí ag sliosbhóthar Acomhal 3 (Baile overall length of approximately 10.9 km, and commences at Junction 3 Bhlainséir/Mullach Eadrad) ó dheas ón N3 agus leanann sí ar aghaidh (Blanchardstown / Mulhuddart) southbound off-slip from the N3 and feadh Bhóthar Bhaile Bhlainséir Theas/an R121 isteach in Ionad proceeds along the R121 Blanchardstown Road South into the Siopadóireachta Bhaile Bhlainséir. Ó láthair ceann turais nua siar ó Blanchardstown Shopping Centre. From a new terminus to the norththuaidh ó Ionad Siopadóireachta Bhaile Bhlainséir, leanann an Scéim west of Blanchardstown Shopping Centre, the Scheme is routed onto bealach isteach ar Bhóthar na hUaimhe/an N3 trí acomhal Bhóthar the N3 Navan Road via the Snugborough Road junction and follows the Snugborough, agus leanann sí an N3 agus Bóthar na hUaimhe chomh N3 and Navan Road as far as the junction with the Old Cabra Road, fada leis an acomhal le Seanbhóthar na Cabraí, agus leanann sí bealach then routed along the Old Cabra Road, Prussia Street, Manor Street and ansin feadh Sheanbhóthar na Cabraí, Shráid na Prúise, Shráid an Stoneybatter to the junction with King Street North. The Core Bus Mhainéir agus Bhóthar na gCloch go dtí an t-acomhal le Sráid an Rí Corridor is then routed via Blackhall Place as far as the junction with Thuaidh. Leanann an Chroíchonair Bus bealach ansin feadh Phlás Ellis Quay. At the Stoneybatter / Brunswick Street North junction, Blackhall chomh fada leis an acomhal le Cé Ellis. Ag an acomhal idir cyclists are routed along Brunswick Street North, George's Lane and Bóthar na gCloch agus Sráid Brunswick Thuaidh, leanfaidh rothaithe Queen Street as far as the junction with Ellis Quay / Arran Quay, all in bealach feadh Shráid Brunswick Thuaidh, Lána Sheoirse agus Shráid na the County of Dublin and within the Dublin City Council (DCC) and Banríona chomh fada leis an acomhal le Cé Ellis/Cé Árann, a bhfuil Fingal County Council (FCC) administrative areas. gach ceann díobh lonnaithe i gContae Bhaile Átha Cliath agus laistigh de limistéar riaracháin Chomhairle Cathrach Bhaile Átha Cliath nó de limistéar riaracháin Chomhairle Contae Fhine Gall.

Tabharfar fógra aonair i scríbhinn d'úinéirí, léasaithe agus áititheoirí na Owners, lessees and occupiers of the land and/or rights described in talún agus/nó na gceart a thuairiscítear i gCuid I, i gCuid II agus i gCuid Part I, Part II and Part IV of the Schedule will receive individual written IV den Sceideal.

"BLANCHARDSTOWN TO CITY CENTRE CORE BUS CORRIDOR SCHEME **COMPULSORY PURCHASE ORDER 2022**"

the Housing Act, 1966, and the Third Schedule thereto, as extended by Planning and Development Act, 2000 (as amended), Section 184 of the which is about to be submitted to An Bord Pleanála for confirmation.

notice.

gcéanna

eile

eile.

Ba cheart agóid i gcoinne an ordaithe a dhéanamh i scríbhinn chuig An Any objection to the order should be made in writing to An Bord Bord Pleanála (An Rannóg um Fhorbairt Bonneagair Straitéisigh), Pleanála (Strategic Infrastructure Division), 64 Marlborough 64 Sráid Maoilbhríde, Baile Átha Cliath 1, D01 V902, chun go Street, Dublin 1, D01 V902, so as to reach the said Board before sroichfidh sí an Bord sin roimh **5.30pm an 30^ú lá** de Lúnasa 2022. 5.30pm on the 30th day of August 2022.

go dtí go mbeidh an agóid/na hagóidí breithnithe aige.

Roimh dó a chinneadh a dhéanamh i dtaobh an tOrdú Ceannaigh Before making its decision on an application to confirm the Compulsory Purchase Order, the Board must consider any objection Éigeantaigh a dheimhniú nó gan é a dheimhniú, ní foláir don Bhord made and not withdrawn, any additional submissions or observations breithniú a dhéanamh ar aon agóid a dhéantar agus nach dtarraingítear siar, ar aon aighneachtaí nó tuairimí breise a dhéantar de bhun iarraidh made pursuant to a request by the Board under Section 217A of the ón mBord faoi alt 217A den Acht um Pleanáil agus Forbairt, 2000 (arna Planning and Development Act 2000 (as amended) and any report of leasú), agus ar aon tuarascáil ón duine a sheol an éisteacht ó bhéal, i gcás the person who held the oral hearing, if such an oral hearing takes go seolfar éisteacht ó bhéal den sórt sin. place.

Más cuí leis, féadfaidh an Bord an fháil éigeantach nó aon chuid di a The Board, if it thinks fit, may confirm the compulsory acquisition or dheimhniú, fara nó d'éagmais coinníollacha nó modhnuithe, nó an fháil any part thereof, with or without conditions or modifications, or to annul éigeantach nó aon chuid di a neamhniú. the compulsory acquisition or any part thereof.

Maidir le Tuarascáil ar Mheasúnacht Tionchair Timpeallachta, agus An Environmental Impact Assessment Report, and a Natura Impact Statement, for which separate public notice has been given, have been Ráiteas Tionchair Natura, ar tugadh fógra poiblí leithleach ina thaobh, ullmhaíodh iad i ndáil leis an bhforbairt a bheartaítear a dhéanamh ar an prepared in respect of the development which it is proposed to carry talamh. Fianaise (i) maidir leis na héifeachtaí is dóigh a bheidh ag an out on the land. Evidence in relation to (i) the likely effects on the bhforbairt bheartaithe ar an gcomhshaol, (ii) maidir le himpleacht na environment of the proposed development, (ii) the implication of the forbartha beartaithe do phleanáil chuí agus forbairt inchothaithe sa proposed development for proper planning and sustainable limistéar ina mbeartaítear an fhorbairt bheartaithe a shuíomh, agus (iii) development in the area in which it is proposed to situate the proposed maidir leis na héifeachtaí suntasacha is dóigh a bheidh ag an bhforbairt development and (iii) the likely significant effects of the proposed development on European Sites may be heard at any oral hearing, that bheartaithe ar Láithreáin Eorpacha, féadfar í a éisteacht ag aon éisteacht ó bhéal a d'fhéadfaí a sheoladh. may be held.

den talamh sin, nó thar talamh atá tadhlach leis an talamh sin arna fháil associated with the land so acquired or any part thereof. amhlaidh nó le haon chuid den talamh sin nó a bhaineann leis an

gCuid III (Roinn B) den Sceideal a shrianadh, nó cur isteach orthu ar shlí the public rights described in Part III (Section B) of the Schedule.

i gCuid IV (Roinn B) den Sceideal a shrianadh, nó cur isteach orthu ar shlí the private rights described in Part IV (Section B) of the Schedule.

i gCuid IV (Roinn C) den Sceideal a shrianadh, nó cur isteach orthu ar shlí eile, go sealadach.

Ní fhéadfaidh an Bord:-

- (a) ordú ceannaigh éigeantaigh i ndáil leis an talamh a dheimhniú más rud é go ndéanann úinéir, léasaí nó áititheoir na talún agóid i ndáil leis an bhfáil is agóid nach dtarraingítear siar:
- (b) ordú lena n-údaraítear ceart slí poiblí a mhúchadh nó a shrianadh. nó cur isteach air ar shlí eile, a dheimhniú más ann d'agóid i gcoinne an ceart slí poiblí a mhúchadh nó a shrianadh, nó i gcoinne cur isteach air, is agóid nach dtarraingítear siar;
- (c) ordú lena n-údaraítear ceart príobháideach a fháil nó a shrianadh, nó cur isteach air, a dheimhniú más ann d'agóid ó úinéir, léasaí nó áititheoir an chirt phríobháidigh i gcoinne an ceart príobháideach a fháil nó a shrianadh, nó i gcoinne cur isteach air, is agóid nach dtarraingítear siar.

Forbairt, 2000 (arna leasú), chun éisteacht ó bhéal a sheoladh.

Údarófar don Údarás leis an ordú na cearta slí poiblí a thuairiscítear i The order will authorise the NTA to extinguish the public rights gCuid III (Roinn A) den Sceideal a ghabhann leis seo a mhúchadh trí described in Part III (Section A) of the Schedule hereto, by order made ordú arna dhéanamh aige tar éis dó an talamh a fháil, i gcás go mbeidh by it after it has acquired the land, where the said public rights are over na cearta slí poiblí thar an talamh arna fháil amhlaidh nó thar aon chuid the land so acquired or any part thereof, or over land adjacent to or

Údarófar don Údarás leis an ordú na cearta slí poiblí a thuairiscítear i The order will authorise the NTA to restrict or otherwise interfere with

Údarófar don Údarás leis an ordú na cearta príobháideacha a thuairiscítear The order will authorise the NTA to restrict or otherwise interfere with

Údarófar don Údarás leis an ordú na cearta príobháideacha a thuairiscítear The order will authorise the NTA to temporarily restrict or otherwise interfere with the private rights described in Part IV (Section C) of the Schedule

The Board cannot confirm:-

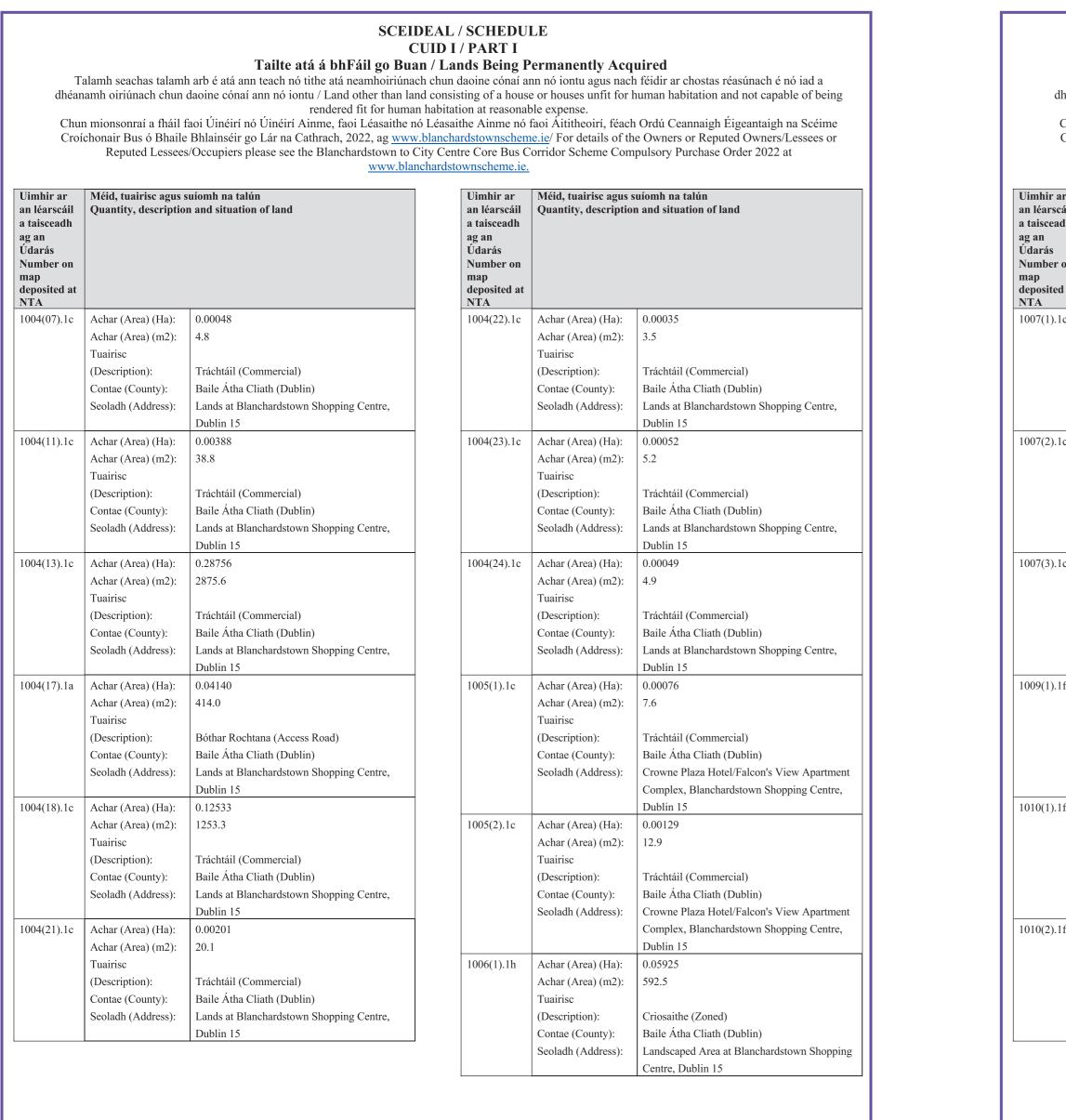
- (a) a compulsory purchase order in respect of the land if an objection is made in respect of the acquisition by an owner, lessee or occupier of the land, and not withdrawn:
- (b) an order which authorises the extinguishment, restriction or interference with a public right of way if there is an objection to the extinguishment, restriction or interference with a public right of way which is not withdrawn:
- (c) an order which authorises the acquisition, restriction or interference with a private right if there is an objection to the acquisition, restriction or interference with the private right by an owner, lessee or occupier of the private right which is not withdrawn.
- until it has considered the objection(s).

Tá lánrogha ag an mBord Pleanála faoi alt 218 den Acht um Pleanáil agus An Bord Pleanála has an absolute discretion under Section 218 of the Planning and Development Act 2000 (as amended) to hold an oral hearing.

neiceáil ag	<u> </u>	rscáileanna dá dtagraítear ann a An Bord Pleanála,		order and of the maps re ransport Authority	ferred to in it may be seen at: An Bord Pleanála,		héanamh oiriúnach chu	Tailte atá á bhFáil g nh arb é atá ann teach nó tithe atá neamho n daoine cónaí ann nó iontu / Land other th rendered fit for l faoi Úinéirí nó Úinéirí Ainme, faoi Léasa
Lá	Dún Scéine na Fhearchair le Átha Cliath 2 D02 WT20	64 Sráid Maoilbhríde, Baile Átha Cliath 1, D01 V902	Ha D	oún Scéine rcourt Lane Dublin 2 002 WT20	64 Marlborough Street, Dublin 1, D01 V902	Uimhir a		le Bhlainséir go Lár na Cathrach, 2022, ag es/Occupiers please see the Blanchardstow ww suíomh na talún
Iháirt an 3 fá cóip den r an suíom Froíchonair	30 Lúnasa 2022 . ordú agus de na léarscáile	:30pm ón Máirt an 5 Iúil go dtí an anna dá dtagraítear ann ar fáil freisin daráis Náisiúnta Iompair don Scéin go Lár na Cathrach ag:	Tuesday 5 th o n A copy of the on the Nationa City Centre C	of July 2022 to Tuesday order and of the maps r	eferred to in it are also available rebsite for the Blanchardstown to	an léarsca a taiscead ag an Údarás Number o map deposited NTA	il Quantity, description n at	n and situation of land
	an 30ú lá seo de Mheithea			^h day of June 2022.		1002(09).	f Achar (Area) (Ha): Achar (Area) (m2):	0.01999 199.9
		IIII 2022.					Tuairisc (Description):	Áineas (Recreational)
	u <u>gher</u> meagar BusConnects Bh Náisiúnta Iompair	aile Átha Cliath		<u>ner</u> Connects Dublin Infrastr sport Authority	ucture		Contae (County): Seoladh (Address):	 Aineas (Recreational) Baile Átha Cliath (Dublin) Ground adjoining N3, Blanchardstown, D 15
oiriúnach Chun i	chun daoine cónaí ann nó io mionsonraí a fháil faoi Úinéi r Bus ó Bhaile Bhlainséir go	rí nó Úinéirí Ainme, faoi Léasaithe nó L Lár na Cathrach, 2022, ag <u>www.blancha</u> ease see the Blanchardstown to City Cen <u>www.blanch</u> a talún	daoine cónaí ann nó i a house or houses un n at reasonable exper éasaithe Ainme nó fa ardstownscheme.ie / ntre Core Bus Corrido ardstownscheme.ie	ontu agus nach féidir ar ch fit for human habitation an nse aoi Áititheoirí, féach Ordú For details of the Owners o	l not capable of being rendered fit for Ceannaigh Éigeantaigh na Scéime r Reputed Owners/Lessees or Reputed chase Order 2022 at	1002(11).	(Description): Contae (County): Seoladh (Address): f Achar (Area) (Ha): Achar (Area) (m2): Tuairisc (Description): Contae (County):	Áineas (Recreational) Baile Átha Cliath (Dublin) Ground adjoining N3, Blanchardstown, D 15 0.03094 309.4 Áineas (Recreational) Baile Átha Cliath (Dublin)
taisceadh g an darás umber on ap eposited at TA			a taisceadh ag an Údarás Number on map deposited at NTA	Quantity, accerption and s		1002(12).	Seoladh (Address):	Ground adjoining N3, Blanchardstown, D 15 0.00129 12.9
01(1).1a	Achar (Area) (Ha): 2.88751 Achar (Area) (m2): 28875.1 Tuairisc		1002(05).1h	Achar (Area) (Ha): 0.00228 Achar (Area) (m2): 22.8 Tuairisc			(Description): Contae (County): Seoladh (Address):	Leaba abhann (Riverbed) Baile Átha Cliath (Dublin) Ground adjoining N3, Blanchardstown, D 15
	Contae (County): Baile Áth Seoladh (Address): Lands at	ochtana (Access Road) a Cliath (Dublin) Blanchardstown Shopping Centre, Istown, Dublin 15	1002(06).1h	Contae (County): Baile Át	e (Zoned) na Cliath (Dublin) mbankment off Navan Road, Dublin 15	1002(17).	Achar (Area) (m2): Tuairisc	0.07508 750.8
2(01).1f	Achar (Area) (Ha): 0.01560 Achar (Area) (m2): 156.0 Tuairisc (Description): Áineas (F	ecreational)		· · · ·	ne (Zoned) na Cliath (Dublin)		(Description): Contae (County): Seoladh (Address):	Áineas (Recreational) Baile Átha Cliath (Dublin) Land adjoining Mill Road, Blanchardstov Dublin 15
	Contae (County): Baile Áth	a Cliath (Dublin) /hitestown Grove, Blanchardstown,	1002(08).1f		mbankment off Navan Road, Dublin 15	1002(18).	Achar (Area) (m2): Tuairisc	0.01039 103.9
2(04).1h	Achar (Area) (Ha): 0.16763 Achar (Area) (m2): 1676.3 Tuairisc			Contae (County): Baile Át	Recreational) na Cliath (Dublin) adjoining N3, Blanchardstown, Dublin 15		(Description): Contae (County): Seoladh (Address):	Criosaithe (Zoned) Baile Átha Cliath (Dublin) Land at junction of Herbert Road and Mil Road, Blanchardstown, Dublin 15

CUID I / PART I Buan / Lands Being Permanently Acquired iúnach chun daoine cónaí ann nó iontu agus nach féidir ar chostas réasúnach é nó iad a an land consisting of a house or houses unfit for human habitation and not capable of being uman habitation at reasonable expense. the nó Léasaithe Ainme nó faoi Áititheoirí, féach Ordú Ceannaigh Éigeantaigh na Scéime www.blanchardstownscheme.ie/ For details of the Owners or Reputed Owners/Lessees or n to City Centre Core Bus Corridor Scheme Compulsory Purchase Order 2022 at *Lblanchardstownscheme.ie.*

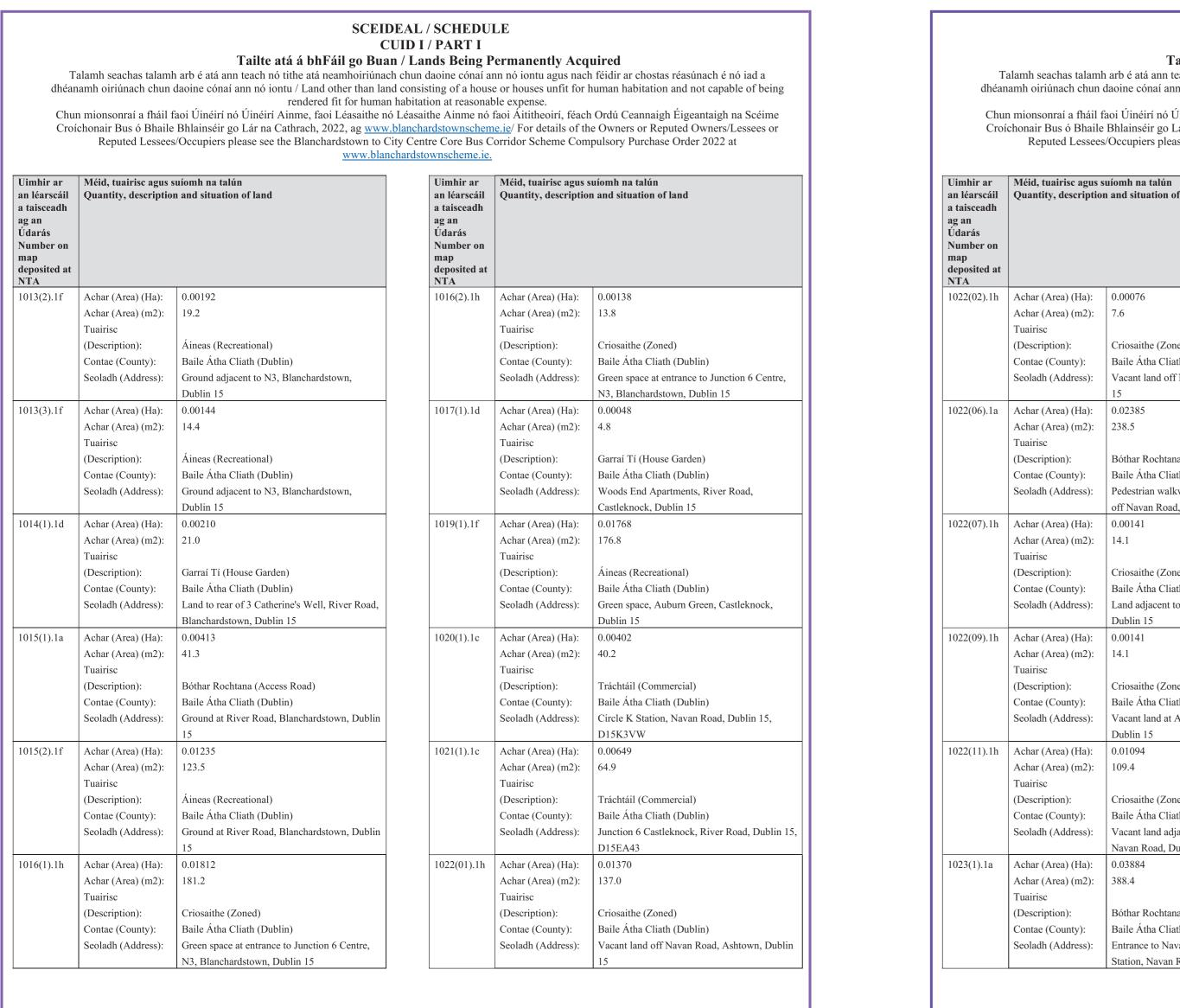
Uimhir ar	Méid, tuairisc agus s	suíomh na talún				
an léarscáil		n and situation of land				
a taisceadh						
ag an						
Údarás Normely en en						
Number on map						
deposited at						
NTA		1				
1002(19).1h	Achar (Area) (Ha):	0.09850				
	Achar (Area) (m2):	985.0				
	Tuairisc					
	(Description):	Criosaithe (Zoned)				
	Contae (County):	Baile Átha Cliath (Dublin)				
	Seoladh (Address):	Green area adjacent to New River Road,				
		Castleknock, Dublin 15				
1003(1).1c	Achar (Area) (Ha):	0.01501				
	Achar (Area) (m2):	150.1				
	Tuairisc					
	(Description):	Tráchtáil (Commercial)				
	Contae (County):	Baile Átha Cliath (Dublin)				
	Seoladh (Address):	Eir, Blanchardstown Centre, Dublin 15,				
		D15KP23				
1004(01).1c	Achar (Area) (Ha):	0.00470				
	Achar (Area) (m2):	47.0				
	Tuairisc					
	(Description):	Tráchtáil (Commercial)				
	Contae (County):	Baile Átha Cliath (Dublin)				
	Seoladh (Address):	Access Roadway at Blanchardstown Shopping				
		Centre, Blanchardstown, Dublin 15				
1004(02).1c	Achar (Area) (Ha):	0.01183				
	Achar (Area) (m2):	118.3				
	Tuairisc					
	(Description):	Tráchtáil (Commercial)				
	Contae (County):	Baile Átha Cliath (Dublin)				
	Seoladh (Address):	Access Roadway at Blanchardstown Shopping				
		Centre, Blanchardstown, Dublin 15				
1004(05).1c	Achar (Area) (Ha):	0.17237				
	Achar (Area) (m2):	1723.7				
	Tuairisc					
	(Description):	Tráchtáil (Commercial)				
	Contae (County):	Baile Átha Cliath (Dublin)				
	Seoladh (Address):	Lands at Blanchardstown Shopping Centre,				
		Dublin 15				
1004(06).1c	Achar (Area) (Ha):	0.01537				
	Achar (Area) (m2):	153.7				
	Tuairisc					
	(Description):	Tráchtáil (Commercial)				
	Contae (County):	Baile Átha Cliath (Dublin)				
	Seoladh (Address):	Lands at Blanchardstown Shopping Centre,				
	i	11 0 /				



Tailte atá á bhFáil go Buan / Lands Being Permanently Acquired

Talamh seachas talamh arb é atá ann teach nó tithe atá neamhoiriúnach chun daoine cónaí ann nó iontu agus nach féidir ar chostas réasúnach é nó iad a dhéanamh oiriúnach chun daoine cónaí ann nó iontu / Land other than land consisting of a house or houses unfit for human habitation and not capable of being rendered fit for human habitation at reasonable expense.

ir ar rscáil ceadh ás ber on ited at	Méid, tuairisc agus suíomh na talún Quantity, description and situation of land		Uimhir ar an léarscáil a taisceadh ag an Údarás Number on map deposited at NTA	Méid, tuairisc agus suíomh na talún Quantity, description and situation of land	
1).1c	Achar (Area) (Ha): 0.09061		1010(3).1f	Achar (Area) (Ha):	0.00226
	Achar (Area) (m2):	906.1		Achar (Area) (m2):	22.6
	Tuairisc			Tuairisc	
	(Description):	Tráchtáil (Commercial)		(Description):	Áineas (Recreational)
	Contae (County):	Baile Átha Cliath (Dublin)		Contae (County):	Baile Átha Cliath (Dublin)
	Seoladh (Address):	Lands at Blanchardstown Shopping Centre,		Seoladh (Address):	Ground adjoining N3 & Waste Water P
		Dublin 15			Station, Blanchardstown, Dublin 15
2).1c	Achar (Area) (Ha):	0.41447	1010(4).1g	Achar (Area) (Ha):	0.00071
	Achar (Area) (m2):	4144.7		Achar (Area) (m2):	7.1
	Tuairisc			Tuairisc	
	(Description):	Tráchtáil (Commercial)		(Description):	Leaba abhann (Riverbed)
	Contae (County):	Baile Átha Cliath (Dublin)		Contae (County):	Baile Átha Cliath (Dublin)
	Seoladh (Address):	Lands at Blanchardstown Shopping Centre,		Seoladh (Address):	Ground adjoining N3 & Waste Water Pr
		Dublin 15			Station, Blanchardstown, Dublin 15
3).1c	Achar (Area) (Ha):	0.02514	1011(1).1h	Achar (Area) (Ha):	0.02130
	Achar (Area) (m2):	251.4		Achar (Area) (m2):	213.0
	Tuairisc			Tuairisc	
	(Description):	Tráchtáil (Commercial)		(Description):	Criosaithe (Zoned)
	Contae (County):	Baile Átha Cliath (Dublin)		Contae (County):	Baile Átha Cliath (Dublin)
	Seoladh (Address):	Lands at Blanchardstown Shopping Centre,		Seoladh (Address):	Embankment to rear of 1&3 Herbert Ro
		Dublin 15			Blanchardstown, Dublin 15
).1f	Achar (Area) (Ha):	0.07935	1012(1).1f	Achar (Area) (Ha):	0.01688
	Achar (Area) (m2):	793.5		Achar (Area) (m2):	168.8
	Tuairisc			Tuairisc	
	(Description):	Áineas (Recreational)		(Description):	Áineas (Recreational)
	Contae (County):	Baile Átha Cliath (Dublin)		Contae (County):	Baile Átha Cliath (Dublin)
	Seoladh (Address):	Millennium Park, Blanchardstown Road South,		Seoladh (Address):	Green space & embankment at Millstead
) 10		Blanchardstown, Dublin 15	1012(2) 10		Blanchardstown, Dublin 15
).1f	Achar (Area) (Ha):	0.12275	1012(2).1f	Achar (Area) (Ha):	0.00300
	Achar (Area) (m2):	1227.5		Achar (Area) (m2):	30.0
	Tuairisc	Áinaga (Bagragational)		Tuairisc	Áinaga (Bagraptional)
	(Description):	Áineas (Recreational) Baile Átha Cliath (Dublin)		(Description):	Áineas (Recreational) Baile Átha Cliath (Dublin)
	Contae (County): Seoladh (Address):	Ground adjoining N3 & Waste Water Pump		Contae (County): Seoladh (Address):	Green space & embankment at Millsteau
	Seolauli (Address):	Station, Blanchardstown, Dublin 15		Seolauli (Address):	Blanchardstown, Dublin 15
).1f	Achar (Area) (Ha):	0.00087	1013(1).1f	Achar (Area) (Ha):	0.01806
<i>J</i> .11		8.7	1013(1).11		180.6
	Achar (Area) (m2): Tuairisc	0.7		Achar (Area) (m2): Tuairisc	100.0
	(Description):	Áineas (Recreational)		(Description):	Áineas (Recreational)
	Contae (County):	Baile Átha Cliath (Dublin)		Contae (County):	Baile Átha Cliath (Dublin)
	Seoladh (Address):	Ground adjoining N3 & Waste Water Pump		Seoladh (Address):	Ground adjacent to N3, Blanchardstowr
	Scolauli (Audress):	Station, Blanchardstown, Dublin 15		Scolauli (Audress):	Dublin 15

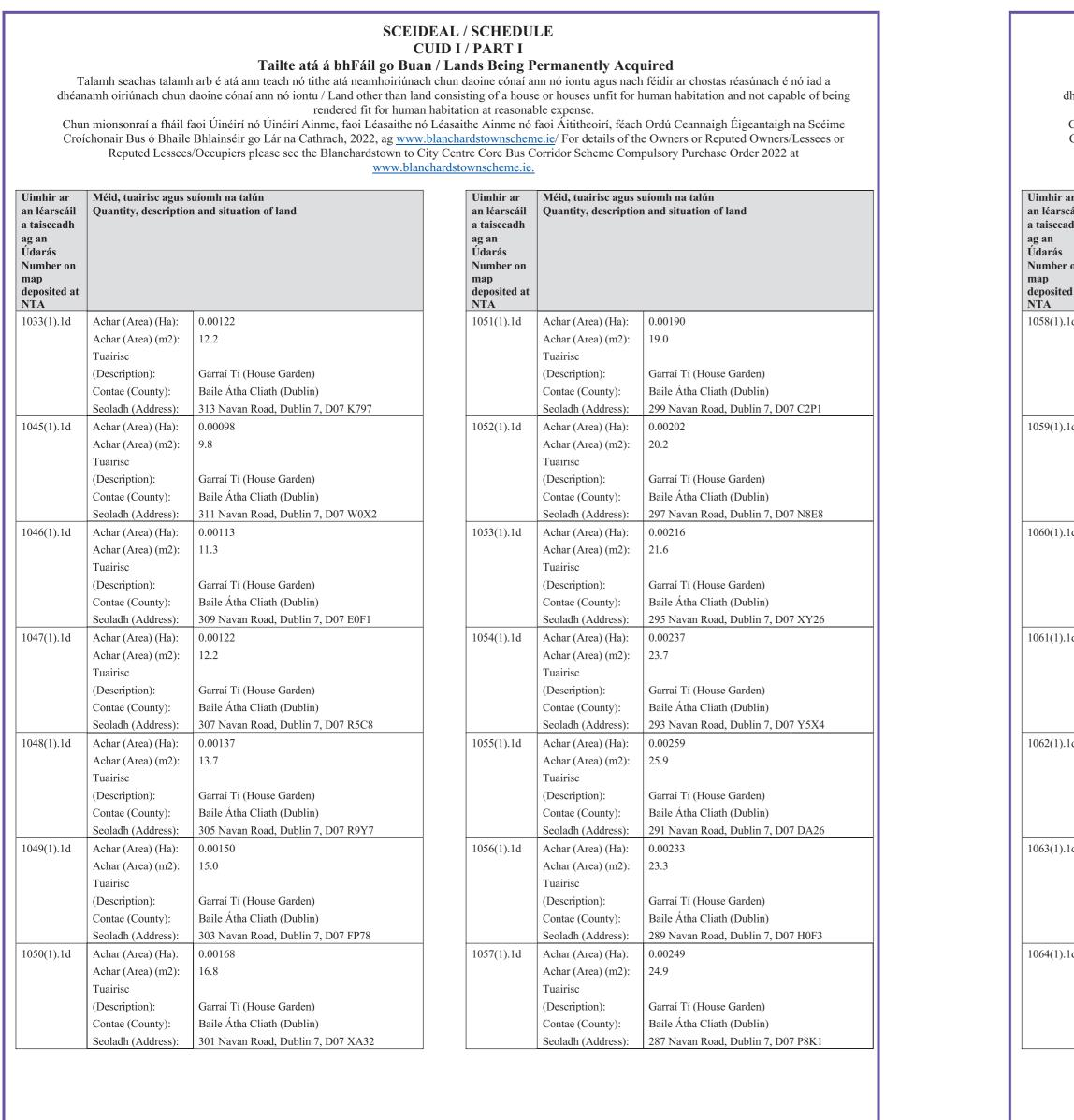


Tailte atá á bhFáil go Buan / Lands Being Permanently Acquired

Talamh seachas talamh arb é atá ann teach nó tithe atá neamhoiriúnach chun daoine cónaí ann nó iontu agus nach féidir ar chostas réasúnach é nó iad a dhéanamh oiriúnach chun daoine cónaí ann nó iontu / Land other than land consisting of a house or houses unfit for human habitation and not capable of being rendered fit for human habitation at reasonable expense.

mhir ar léarscáil taisceadh an darás umber on ap posited at FA	Méid, tuairisc agus s Quantity, descriptio	suíomh na talún n and situation of land	Uimhir ar an léarscáil a taisceadh ag an Údarás Number on map deposited au NTA	Méid, 1 Quanti
22(02).1h	Achar (Area) (Ha):	0.00076	1024(1).1a	Achar (
	Achar (Area) (m2):	7.6		Achar (
	Tuairisc			Tuairis
	(Description):	Criosaithe (Zoned)		(Descri
	Contae (County):	Baile Átha Cliath (Dublin)		Contae
	Seoladh (Address):	Vacant land off Navan Road, Ashtown, Dublin		Seoladi
22/0 0 1		15		
22(06).1a	Achar (Area) (Ha):	0.02385	1025(1).1a	Achar (
	Achar (Area) (m2):	238.5		Achar (
	Tuairisc	Dáthan Dachtana (Access Dacd)		Tuairis
	(Description): Contae (County):	Bóthar Rochtana (Access Road) Baile Átha Cliath (Dublin)		(Descri Contae
	Seoladh (Address):	Pedestrian walkway at entrance to vacant land		Seolad
	Scoladii (Address).	off Navan Road, Dublin 15		Scolau
22(07).1h	Achar (Area) (Ha):	0.00141	1028(1).1d	Achar
	Achar (Area) (m2):	14.1		Achar (
	Tuairisc			Tuairis
	(Description):	Criosaithe (Zoned)		(Descri
	Contae (County):	Baile Átha Cliath (Dublin)		Contae
	Seoladh (Address):	Land adjacent to Navan Road, Ashtown,		Seolad
		Dublin 15	1029(1).1d	Achar
22(09).1h	Achar (Area) (Ha):	0.00141		Achar
	Achar (Area) (m2):	14.1		Tuairis
	Tuairisc			(Descri
	(Description):	Criosaithe (Zoned)		Contae
	Contae (County):	Baile Átha Cliath (Dublin)		Seolad
	Seoladh (Address):	Vacant land at Ashtown Roundabout, Ashtown,	1030(1).1d	Achar
		Dublin 15		Achar
22(11).1h	Achar (Area) (Ha):	0.01094		Tuairis
	Achar (Area) (m2):	109.4		(Descri
	Tuairisc			Contae
	(Description):	Criosaithe (Zoned)		Seolad
	Contae (County):	Baile Átha Cliath (Dublin)	1031(1).1d	Achar
	Seoladh (Address):	Vacant land adjacent to St. Brigids GAA Club,		Achar
		Navan Road, Dublin 15		Tuairis
23(1).1a	Achar (Area) (Ha):	0.03884		(Descri
	Achar (Area) (m2):	388.4		Contae
	Tuairisc			Seolad
	(Description):	Bóthar Rochtana (Access Road)	1032(1).1d	Achar
	Contae (County):	Baile Átha Cliath (Dublin)		Achar (
	Seoladh (Address):	Entrance to Navan Road Parkway Train		Tuairis
		Station, Navan Road, Dublin 15		(Descri
				Contae

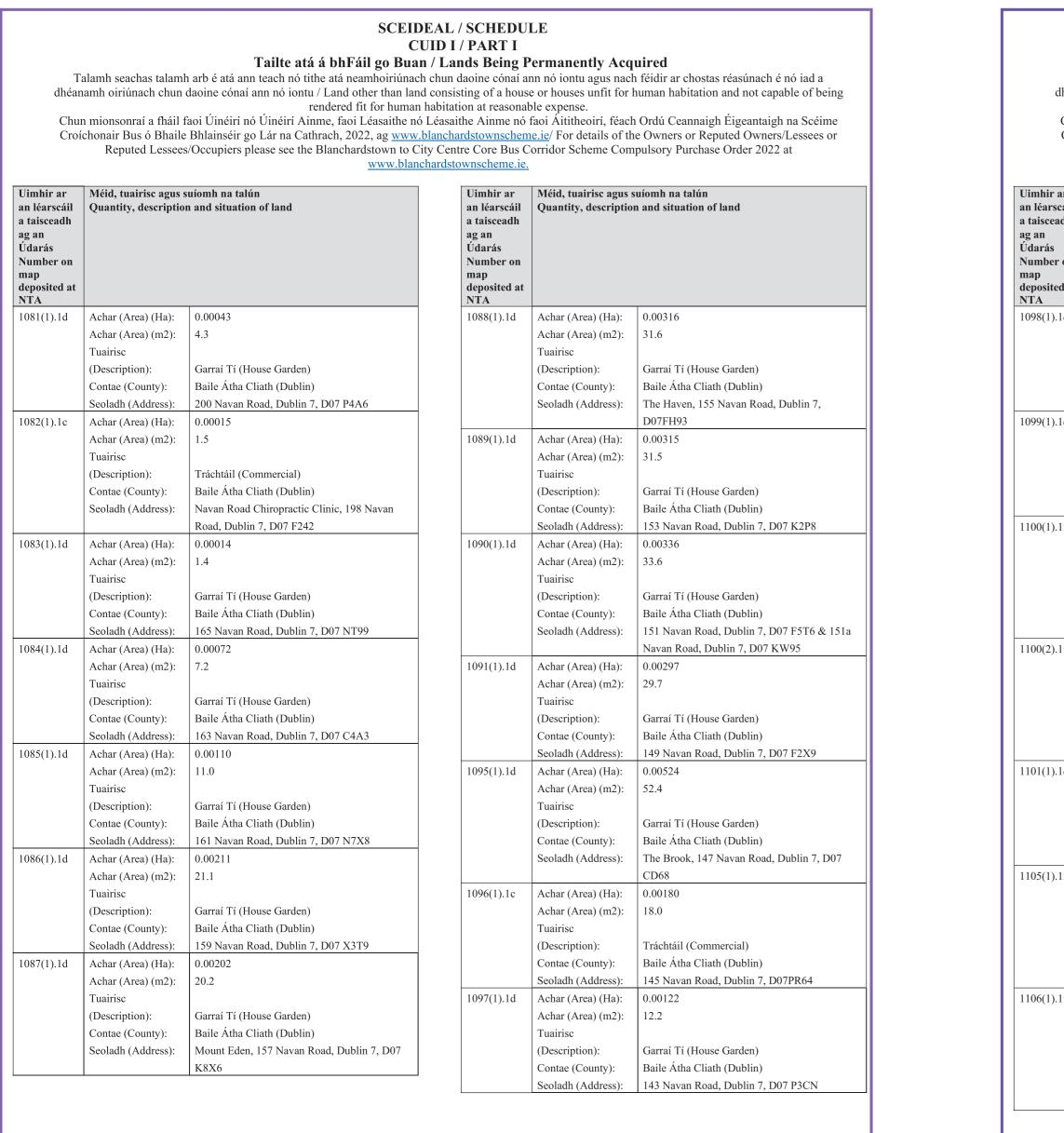
Uimhir ar an léarscáil a taisceadh ag an Údarás Number on map deposited at NTA	Méid, tuairisc agus s Quantity, description	uíomh na talún n and situation of land
1024(1).1a	Achar (Area) (Ha):	0.00927
1024(1).1a	Achar (Area) (m2): Tuairisc	92.7
	(Description):	Bóthar Rochtana (Access Road)
	Contae (County):	Baile Átha Cliath (Dublin)
	Seoladh (Address):	Entrance to Phoenix Industrial Estate, Navan
		Road, Ashtown, Dublin 15
1025(1).1a	Achar (Area) (Ha):	0.02099
	Achar (Area) (m2):	209.9
	Tuairisc	
	(Description):	Bóthar Rochtana (Access Road)
	Contae (County):	Baile Átha Cliath (Dublin)
	Seoladh (Address):	Entrance to Phoenix Park Residential
		Development, Navan Road, Dublin 15
1028(1).1d	Achar (Area) (Ha):	0.00024
	Achar (Area) (m2):	2.4
	Tuairisc	
	(Description):	Garraí Tí (House Garden)
	Contae (County):	Baile Átha Cliath (Dublin)
	Seoladh (Address):	323 Navan Road, Dublin 7, D07 V2N9
1029(1).1d	Achar (Area) (Ha):	0.00028
	Achar (Area) (m2):	2.8
	Tuairisc	
	(Description):	Garraí Tí (House Garden)
	Contae (County):	Baile Átha Cliath (Dublin)
	Seoladh (Address):	321 Navan Road, Dublin 7, D07 X6F5
1030(1).1d	Achar (Area) (Ha):	0.00033
	Achar (Area) (m2):	3.3
	Tuairisc	
	(Description):	Garraí Tí (House Garden)
	Contae (County):	Baile Átha Cliath (Dublin)
	Seoladh (Address):	319 Navan Road, Dublin 7, D07 Y2X2
1031(1).1d	Achar (Area) (Ha):	0.00050
	Achar (Area) (m2):	5.0
	Tuairisc	
	(Description):	Garraí Tí (House Garden)
	Contae (County):	Baile Átha Cliath (Dublin)
	Seoladh (Address):	317 Navan Road, Dublin 7, D07 DC62
1032(1).1d	Achar (Area) (Ha):	0.00064
	Achar (Area) (m2):	6.4
	Tuairisc	
	(Description):	Garraí Tí (House Garden)
	Contae (County):	Baile Átha Cliath (Dublin)
	Seoladh (Address):	315 Navan Road, Dublin 7, D07 E4H2



Tailte atá á bhFáil go Buan / Lands Being Permanently Acquired

Talamh seachas talamh arb é atá ann teach nó tithe atá neamhoiriúnach chun daoine cónaí ann nó iontu agus nach féidir ar chostas réasúnach é nó iad a dhéanamh oiriúnach chun daoine cónaí ann nó iontu / Land other than land consisting of a house or houses unfit for human habitation and not capable of being rendered fit for human habitation at reasonable expense.

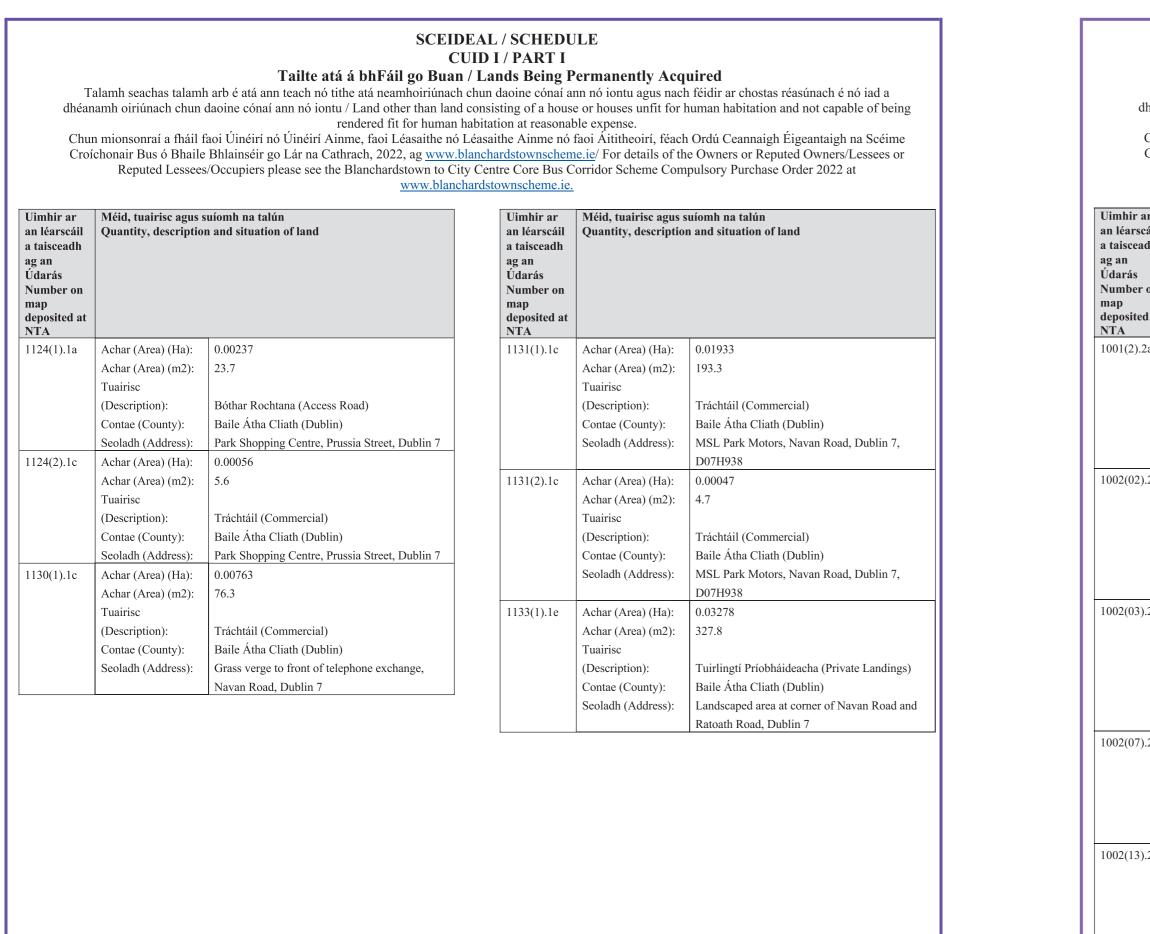
iir ar arscáil cceadh ás ber on sited at	Méid, tuairisc agus suíomh na talún Quantity, description and situation of land		Uimhir ar an léarscá a taisceadh ag an Údarás Number o map deposited NTA	Méid, tuairisc agus suíomh na talún Quantity, description and situation of land		
(1).1d	Achar (Area) (Ha):	0.00200	1065(1).1d	Achar (Area) (Ha):	0.00291	
	Achar (Area) (m2):	20.0		Achar (Area) (m2):	29.1	
	Tuairisc			Tuairisc		
	(Description):	Garraí Tí (House Garden)		(Description):	Garraí Tí (House Garden)	
	Contae (County):	Baile Átha Cliath (Dublin)		Contae (County):	Baile Átha Cliath (Dublin)	
	Seoladh (Address):	285 Navan Road, Dublin 7, D07 X567		Seoladh (Address):	271 Navan Road, Dublin 7, D07 X4T2	
(1).1d	Achar (Area) (Ha):	0.00258	1066(1).1d		0.00264	
	Achar (Area) (m2):	25.8		Achar (Area) (m2):	26.4	
	Tuairisc			Tuairisc		
	(Description):	Garraí Tí (House Garden)		(Description):	Garraí Tí (House Garden)	
	Contae (County):	Baile Átha Cliath (Dublin)		Contae (County):	Baile Átha Cliath (Dublin)	
	Seoladh (Address):	283 Navan Road, Dublin 7, D07 K2Y2		Seoladh (Address):	269 Navan Road, Dublin 7, D07 R527	
(1).1d	Achar (Area) (Ha):	0.00354	1067(1).1d	Achar (Area) (Ha):	0.00249	
	Achar (Area) (m2):	35.4		Achar (Area) (m2):	24.9	
	Tuairisc			Tuairisc		
	(Description):	Garraí Tí (House Garden)		(Description):	Garraí Tí (House Garden)	
	Contae (County):	Baile Átha Cliath (Dublin)		Contae (County):	Baile Átha Cliath (Dublin)	
(4) 4 1	Seoladh (Address):	281 Navan Road, Dublin 7, D07 K44E		Seoladh (Address):	267 Navan Road, Dublin 7, D07 E9K3	
(1).1d	Achar (Area) (Ha):	0.00370	1070(1).1d	Achar (Area) (Ha):	0.00699	
	Achar (Area) (m2):	37.0		Achar (Area) (m2):	69.9	
	Tuairisc			Tuairisc		
	(Description):	Garraí Tí (House Garden) Baile Átha Cliath (Dublin)		(Description):	Garraí Tí (House Garden)	
	Contae (County):	279 Navan Road, Dublin 7, D07 V5X8		Contae (County):	Baile Átha Cliath (Dublin) Green Space at Belleville, Blackhorse Avenue,	
(1) 1.4	Seoladh (Address):			Seoladh (Address):	Dublin 7	
(1).1d	Achar (Area) (Ha): Achar (Area) (m2):	0.00359 35.9	1079(1).1f	Achar (Area) (Ha):	0.03425	
	Tuairisc	55.7	10/9(1).11	Achar (Area) (m2):	342.5	
	(Description):	Garraí Tí (House Garden)		Tuairisc	572.5	
	Contae (County):	Baile Átha Cliath (Dublin)		(Description):	Áineas (Recreational)	
	Seoladh (Address):	277 Navan Road, Dublin 7, D07 E3CP		Contae (County):	Baile Átha Cliath (Dublin)	
(1).1d	Achar (Area) (Ha):	0.00336		Seoladh (Address):	Kempton Avenue, Navan Road, Dublin 7	
	Achar (Area) (m2):	33.6	1079(2).1f		0.03367	
	Tuairisc			Achar (Area) (m2):	336.7	
	(Description):	Garraí Tí (House Garden)		Tuairisc		
	Contae (County):	Baile Átha Cliath (Dublin)		(Description):	Áineas (Recreational)	
	Seoladh (Address):	275 Navan Road, Dublin 7, D07R5Y3		Contae (County):	Baile Átha Cliath (Dublin)	
(1).1d	Achar (Area) (Ha):	0.00323		Seoladh (Address):	Kempton Avenue, Navan Road, Dublin 7	
	Achar (Area) (m2):	32.3	1080(1).1d	Achar (Area) (Ha):	0.00067	
	Tuairisc			Achar (Area) (m2):	6.7	
	(Description):	Garraí Tí (House Garden)		Tuairisc		
	Contae (County):	Baile Átha Cliath (Dublin)		(Description):	Garraí Tí (House Garden)	
	Seoladh (Address):	273 Navan Road, Dublin 7, D07 R6C6		Contae (County):	Baile Átha Cliath (Dublin)	
				Seoladh (Address):	202 Navan Road, Dublin 7, D07 VX92	



Tailte atá á bhFáil go Buan / Lands Being Permanently Acquired

Talamh seachas talamh arb é atá ann teach nó tithe atá neamhoiriúnach chun daoine cónaí ann nó iontu agus nach féidir ar chostas réasúnach é nó iad a dhéanamh oiriúnach chun daoine cónaí ann nó iontu / Land other than land consisting of a house or houses unfit for human habitation and not capable of being rendered fit for human habitation at reasonable expense.

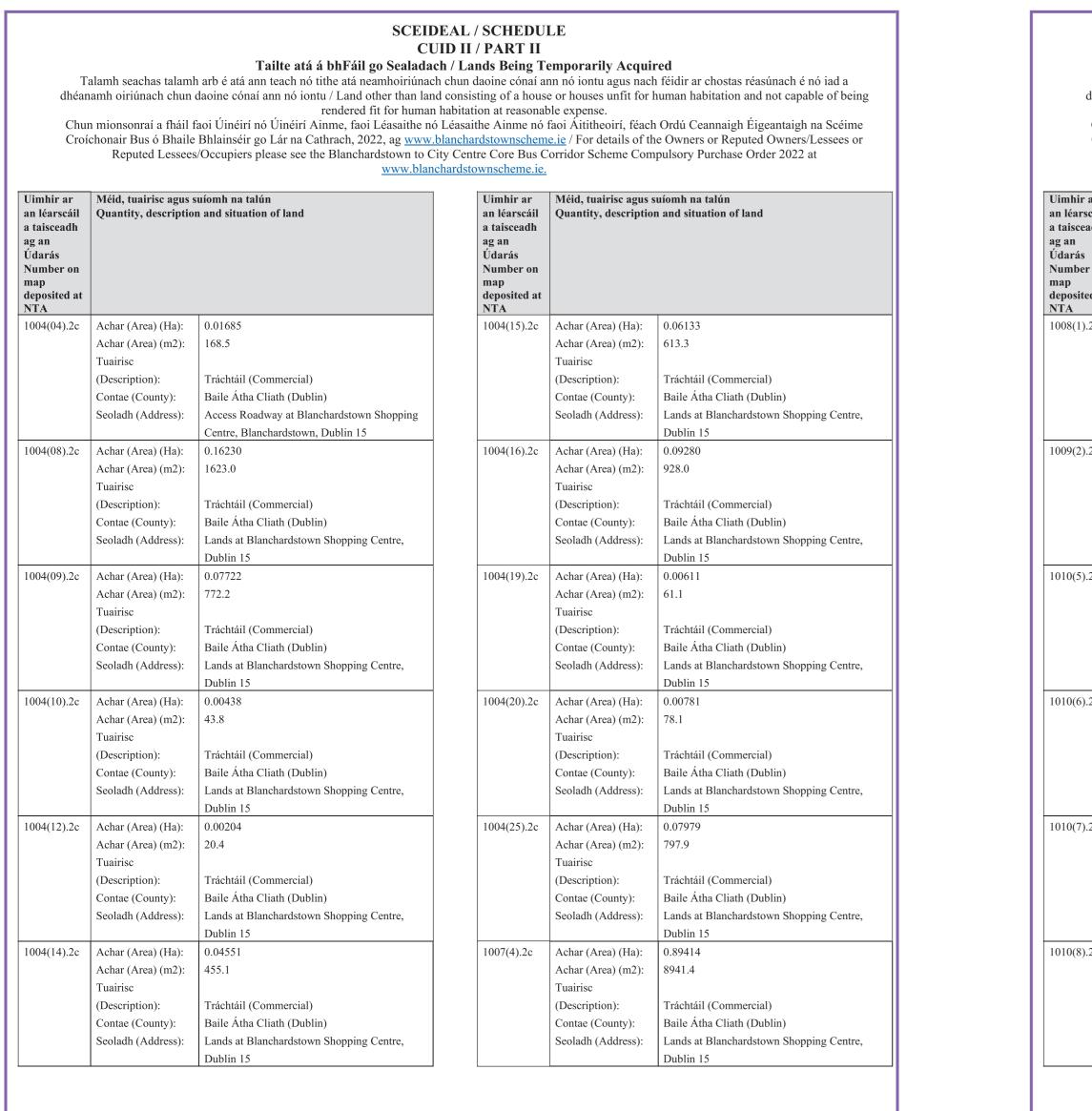
ar scáil adh r on ed at	Méid, tuairisc agus suíomh na talún Quantity, description and situation of land		Uimhir ar an léarscáil a taisceadh ag an Údarás Number on map deposited at NTA	Méid, tuairisc agus suíomh na talún Quantity, description and situation of land	
.1d	Achar (Area) (Ha):	0.00068	1111(1).1d	Achar (Area) (Ha):	0.00317
	Achar (Area) (m2):	6.8		Achar (Area) (m2):	31.7
	Tuairisc			Tuairisc	
	(Description):	Garraí Tí (House Garden)		(Description):	Garraí Tí (House Garden)
	Contae (County):	Baile Átha Cliath (Dublin)		Contae (County):	Baile Átha Cliath (Dublin)
	Seoladh (Address):	141 Navan Road, Dublin 7, D07 Y5R5		Seoladh (Address):	265 Navan Road, Dublin 7, D07
.1d	Achar (Area) (Ha):	0.00089	1115(1).1f	Achar (Area) (Ha):	0.02285
	Achar (Area) (m2):	8.9		Achar (Area) (m2):	228.5
	Tuairisc			Tuairise	
	(Description):	Garraí Tí (House Garden)		(Description):	Áineas (Recreational)
	Contae (County):	Baile Átha Cliath (Dublin)		Contae (County):	Baile Átha Cliath (Dublin)
	Seoladh (Address):	139 Navan Road, Dublin 7, D07 DC03		Seoladh (Address):	Belvedere College Sports Ground
.1i	Achar (Area) (Ha):	0.00245			Dublin 7, D07 A586
	Achar (Area) (m2):	24.5	1116(1).1d	Achar (Area) (Ha):	0.00041
	Tuairisc			Achar (Area) (m2):	4.1
	(Description):	Pobal (Community)		Tuairisc	
	Contae (County):	Baile Átha Cliath (Dublin)		(Description):	Garraí Tí (House Garden)
	Seoladh (Address):	An Garda Síochána, Cabra Garda Station,		Contae (County):	Baile Átha Cliath (Dublin)
		Navan Road, Dublin 7, D07 XN61		Seoladh (Address):	212 Navan Road, Dublin 7, D07 H
li	Achar (Area) (Ha):	0.00534	1117(1).1d	Achar (Area) (Ha):	0.00090
	Achar (Area) (m2):	53.4		Achar (Area) (m2):	9.0
	Tuairisc			Tuairisc	
	(Description):	Pobal (Community)		(Description):	Garraí Tí (House Garden)
	Contae (County):	Baile Átha Cliath (Dublin)		Contae (County):	Baile Átha Cliath (Dublin)
	Seoladh (Address):	An Garda Síochána, Cabra Garda Station,		Seoladh (Address):	210 Navan Road, Dublin 7, D07 0
		Navan Road, Dublin 7, D07 XN61	1118(1).1d	Achar (Area) (Ha):	0.00115
1d	Achar (Area) (Ha):	0.00098		Achar (Area) (m2):	11.5
	Achar (Area) (m2):	9.8		Tuairisc	
	Tuairisc			(Description):	Garraí Tí (House Garden)
	(Description):	Garraí Tí (House Garden)		Contae (County):	Baile Átha Cliath (Dublin)
	Contae (County):	Baile Átha Cliath (Dublin)137 Navan Road, Dublin 7, D07H9C9	1110(1) 1.1	Seoladh (Address):	208 Navan Road, Dublin 7, D07 F
;	Seoladh (Address): Achar (Area) (Ha):	0.01452	1119(1).1d	Achar (Area) (Ha): Achar (Area) (m2):	0.00106
li	Achar (Area) (m2):	145.2		Tuairisc	10.0
	Tuairisc			(Description):	Garraí Tí (House Garden)
	(Description):	Pobal (Community)		Contae (County):	Baile Átha Cliath (Dublin)
	Contae (County):	Baile Átha Cliath (Dublin)		Seoladh (Address):	206 Navan Road, Dublin 7, D07 H
	Seoladh (Address):	Saint Joseph's School For Deaf Boys, Navan	1120(1).1d	Achar (Area) (Ha):	0.00093
	2001uuri (1 uur 035).	Road, Dublin 7 D07TH79	1120(1).10	Achar (Area) (m2):	9.3
;	Achar (Area) (Ha):	0.00451		Tuairisc	
i	Achar (Area) (m2):	45.1		(Description):	Garraí Tí (House Garden)
	Tuairisc			Contae (County):	Baile Átha Cliath (Dublin)
	(Description):	Pobal (Community)		Seoladh (Address):	204 Navan Road, Dublin 7, D07W
	Contae (County):	Baile Átha Cliath (Dublin)			Navan Road, Dublin 7, D07PK11
	Seoladh (Address):	Curam Care Home, Navan Road, Dublin 7,	L	L	
	2001aan (11aan 000).	D07YDW4			



Tailte atá á bhFáil go Sealadach / Lands Being Temporarily Acquired

Talamh seachas talamh arb é atá ann teach nó tithe atá neamhoiriúnach chun daoine cónaí ann nó iontu agus nach féidir ar chostas réasúnach é nó iad a dhéanamh oiriúnach chun daoine cónaí ann nó iontu / Land other than land consisting of a house or houses unfit for human habitation and not capable of being rendered fit for human habitation at reasonable expense.

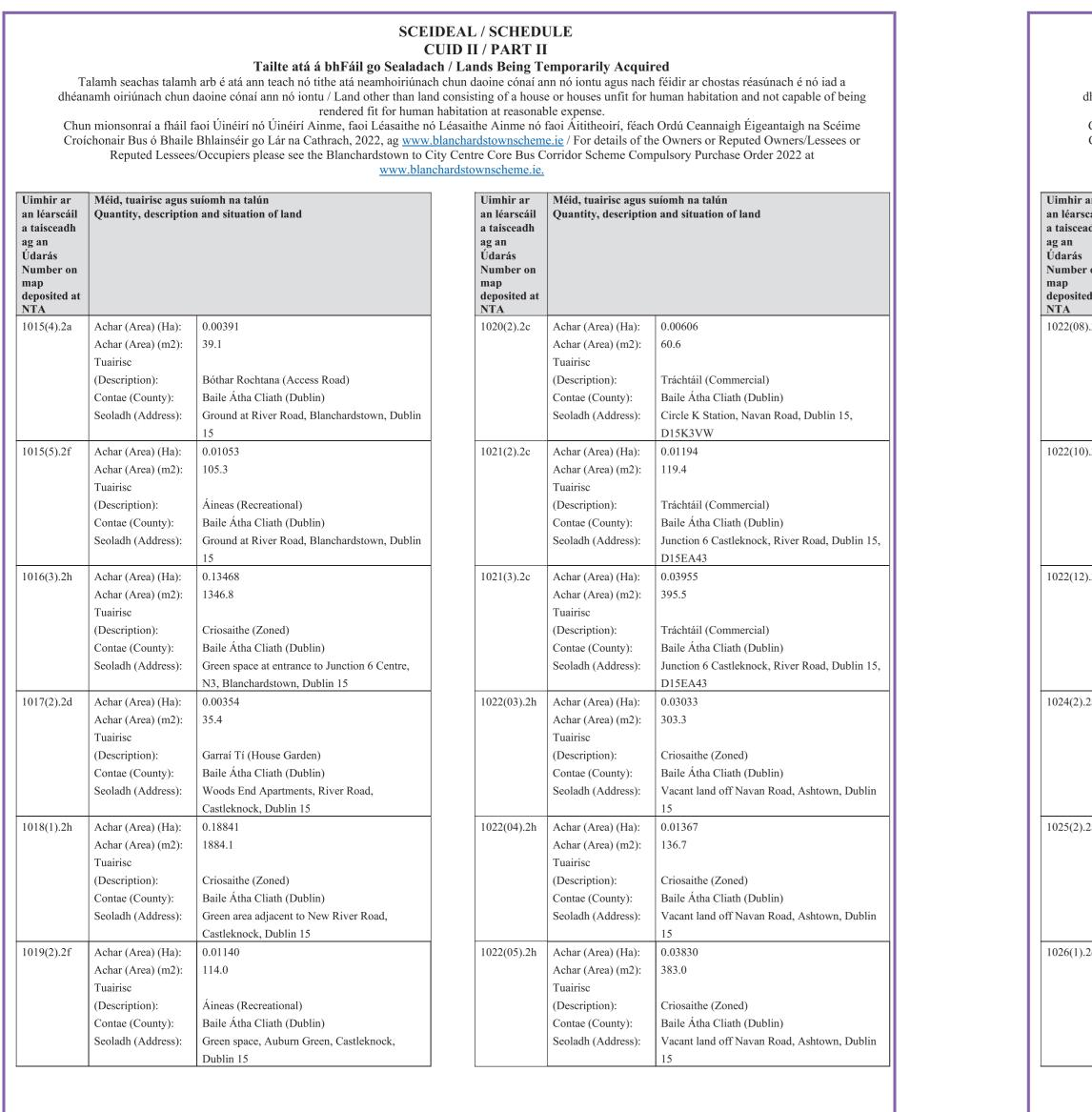
Uimhir ar an léarscáil a taisceadh ag an Údarás Number on map deposited at NTA	un léarscáil Quantity, description and situation of land u taisceadh gan údarás Jumber on nap leposited at		Uimhir ar an léarscáil a taisceadh ag an Údarás Number on map deposited at NTA	Méid, tuairisc agus s Quantity, description	suíomh na talún n and situation of land
1001(2).2a	Achar (Area) (Ha): Achar (Area) (m2): Tuairisc (Description): Contae (County): Seoladh (Address):	0.00346 34.6 Bóthar Rochtana (Access Road) Baile Átha Cliath (Dublin) Lands at Blanchardstown Shopping Centre, Blanchardstown, Dublin 15	1002(15).2f	Achar (Area) (Ha): Achar (Area) (m2): Tuairisc (Description): Contae (County): Seoladh (Address):	0.06428 642.8 Áineas (Recreational) Baile Átha Cliath (Dublin) Ground adjoining N3, Blanchardstown, Dublin 15
1002(02).2f	Achar (Area) (Ha): Achar (Area) (m2): Tuairisc (Description): Contae (County): Seoladh (Address):	0.04476 447.6 Áineas (Recreational) Baile Átha Cliath (Dublin) Land at Whitestown Grove, Blanchardstown, Dublin 15	1002(16).2g	Achar (Area) (Ha): Achar (Area) (m2): Tuairisc (Description): Contae (County): Seoladh (Address):	0.02040 204.0 Leaba abhann (Riverbed) Baile Átha Cliath (Dublin) Ground adjoining N3, Blanchardstown, Dublin 15
1002(03).2f	Achar (Area) (Ha): Achar (Area) (m2): Tuairisc (Description): Contae (County): Seoladh (Address):	0.11600 1160.0 Áineas (Recreational) Baile Átha Cliath (Dublin) Tolka Valley Park Car Park, Blanchardstown, Dublin 15	1002(20).2h	Achar (Area) (Ha): Achar (Area) (m2): Tuairisc (Description): Contae (County): Seoladh (Address):	0.12094 1209.4 Criosaithe (Zoned) Baile Átha Cliath (Dublin) Green area adjacent to New River Road, Castleknock, Dublin 15
1002(07).2h	Achar (Area) (Ha): Achar (Area) (m2): Tuairisc (Description): Contae (County): Seoladh (Address):	0.05212 521.2 Criosaithe (Zoned) Baile Átha Cliath (Dublin) Centre Embankment off Navan Road, Dublin 15	1002(21).2h	Achar (Area) (Ha): Achar (Area) (m2): Tuairisc (Description): Contae (County): Seoladh (Address):	0.20991 2099.1 Criosaithe (Zoned) Baile Átha Cliath (Dublin) Green area adjacent to New River Road,
1002(13).2f	Achar (Area) (Ha): Achar (Area) (m2): Tuairisc (Description): Contae (County): Seoladh (Address):	0.02428 242.8 Áineas (Recreational) Baile Átha Cliath (Dublin) Ground adjoining N3, Blanchardstown, Dublin 15	1003(2).2c	Achar (Area) (Ha): Achar (Area) (m2): Tuairisc (Description): Contae (County): Seoladh (Address):	Castleknock, Dublin 15 0.01802 180.2 Tráchtáil (Commercial) Baile Átha Cliath (Dublin) Eir, Blanchardstown Centre, Dublin 15,
1002(14).2f	Achar (Area) (Ha): Achar (Area) (m2): Tuairisc (Description): Contae (County): Seoladh (Address):	0.10895 1089.5 Áineas (Recreational) Baile Átha Cliath (Dublin) Ground adjoining N3, Blanchardstown, Dublin 15	1004(03).2c	Achar (Area) (Ha): Achar (Area) (m2): Tuairisc (Description): Contae (County): Seoladh (Address):	D15KP23 0.00279 27.9 Tráchtáil (Commercial) Baile Átha Cliath (Dublin) Access Roadway at Blanchardstown Shopping Centre, Blanchardstown, Dublin 15



Tailte atá á bhFáil go Sealadach / Lands Being Temporarily Acquired

Talamh seachas talamh arb é atá ann teach nó tithe atá neamhoiriúnach chun daoine cónaí ann nó iontu agus nach féidir ar chostas réasúnach é nó iad a dhéanamh oiriúnach chun daoine cónaí ann nó iontu / Land other than land consisting of a house or houses unfit for human habitation and not capable of being rendered fit for human habitation at reasonable expense.

iir ar arscáil ceadh ás ber on sited at	Méid, tuairisc agus su Quantity, description	uíomh na talún and situation of land	Uimhir ar an léarscáil a taisceadh ag an Údarás Number on map deposited at NTA	Méid, tuairisc agus suíomh na talún Quantity, description and situation of land		
(1).2c	Achar (Area) (Ha): Achar (Area) (m2): Tuairisc (Description): Contae (County): Seoladh (Address):	0.18912 1891.2 Tráchtáil (Commercial) Baile Átha Cliath (Dublin) Lands at Blanchardstown Shopping Centre,	1012(3).2f	Achar (Area) (Ha): Achar (Area) (m2): Tuairisc (Description): Contae (County): Seoladh (Address):	0.03109 310.9 Áineas (Recreational) Baile Átha Cliath (Dublin) Green space & embankment at Millstead,	
(2).2f	Achar (Area) (Ha): Achar (Area) (m2):	Dublin 15 0.04390 439.0 0	1012(4).2f	Achar (Area) (Ha): Achar (Area) (m2):	Blanchardstown, Dublin 15 0.00390 39.0	
	Achar (Area) (m2): Tuairisc (Description): Contae (County): Seoladh (Address):	Áineas (Recreational) Baile Átha Cliath (Dublin) Millennium Park, Blanchardstown Road South, Blanchardstown, Dublin 15		Achar (Area) (m2): Tuairisc (Description): Contae (County): Seoladh (Address):	Áineas (Recreational) Baile Átha Cliath (Dublin) Green space & embankment at Millstead, Blanchardstown, Dublin 15	
(5).2f	Achar (Area) (Ha): Achar (Area) (m2): Tuairisc (Description): Contae (County): Seoladh (Address):	0.14432 1443.2 Áineas (Recreational) Baile Átha Cliath (Dublin) Ground adjoining N3 & Waste Water Pump Station, Blanchardstown, Dublin 15	1013(4).2f	Achar (Area) (Ha): Achar (Area) (m2): Tuairisc (Description): Contae (County): Seoladh (Address):	0.00722 72.2 Áineas (Recreational) Baile Átha Cliath (Dublin) Ground adjacent to N3, Blanchardstown, Dublin 15	
(6).2f	Achar (Area) (Ha): Achar (Area) (m2): Tuairisc (Description): Contae (County): Seoladh (Address):	0.00730 73.0 Áineas (Recreational) Baile Átha Cliath (Dublin) Ground adjoining N3 & Waste Water Pump Station, Blanchardstown, Dublin 15	1013(5).2f	Achar (Area) (Ha): Achar (Area) (m2): Tuairisc (Description): Contae (County): Seoladh (Address):	0.00308 30.8 Áineas (Recreational) Baile Átha Cliath (Dublin) Ground adjacent to N3, Blanchardstown, Dublin 15	
(7).2f	Achar (Area) (Ha): Achar (Area) (m2): Tuairisc (Description): Contae (County): Seoladh (Address):	0.00582 58.2 Áineas (Recreational) Baile Átha Cliath (Dublin) Ground adjoining N3 & Waste Water Pump Station, Blanchardstown, Dublin 15	1014(2).2d	Achar (Area) (Ha): Achar (Area) (m2): Tuairisc (Description): Contae (County): Seoladh (Address):	0.00861 86.1 Garraí Tí (House Garden) Baile Átha Cliath (Dublin) Land to rear of 3 Catherine's Well, River Road, Blanchardstown, Dublin 15	
(8).2g	Achar (Area) (Ha): Achar (Area) (m2): Tuairisc (Description): Contae (County): Seoladh (Address):	0.00237 23.7 Leaba abhann (Riverbed) Baile Átha Cliath (Dublin) Ground adjoining N3 & Waste Water Pump Station, Blanchardstown, Dublin 15	1015(3).2a	Achar (Area) (Ha): Achar (Area) (m2): Tuairisc (Description): Contae (County): Seoladh (Address):	0.00032 3.2 Bóthar Rochtana (Access Road) Baile Átha Cliath (Dublin) Ground at River Road, Blanchardstown, Dublin 15	

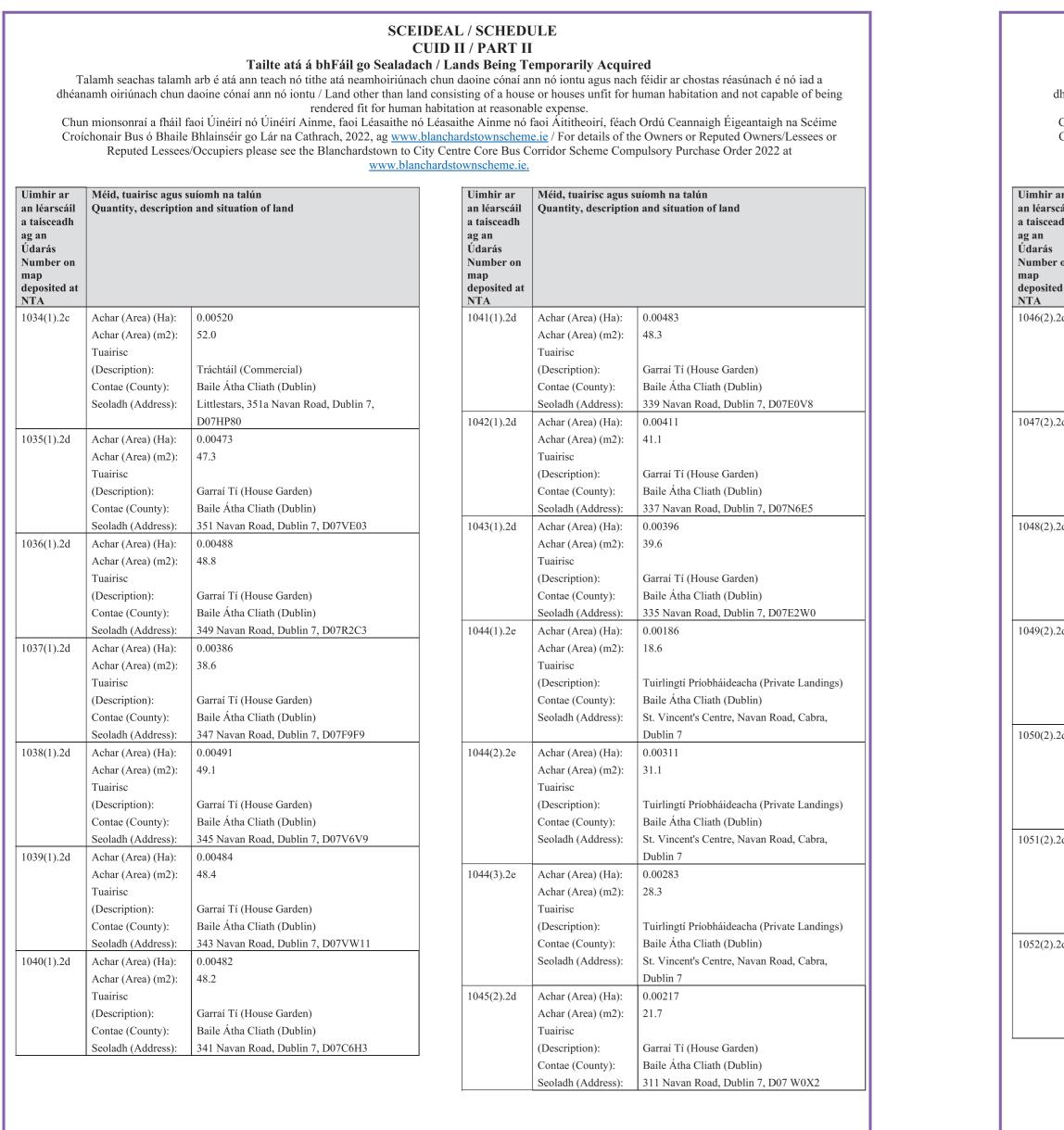


Tailte atá á bhFáil go Sealadach / Lands Being Temporarily Acquired

Talamh seachas talamh arb é atá ann teach nó tithe atá neamhoiriúnach chun daoine cónaí ann nó iontu agus nach féidir ar chostas réasúnach é nó iad a dhéanamh oiriúnach chun daoine cónaí ann nó iontu / Land other than land consisting of a house or houses unfit for human habitation and not capable of being rendered fit for human habitation at reasonable expense.

Uimhir ar an léarscáil a taisceadh ag an Údarás Number on map deposited at NTA	Méid, tuairisc agus s Quantity, descriptio	suíomh na talún n and situation of land
1022(08).2h	Achar (Area) (Ha):	0.00121
	Achar (Area) (m2):	12.1
	Tuairisc	
	(Description):	Criosaithe (Zoned)
	Contae (County):	Baile Átha Cliath (Dublin)
	Seoladh (Address):	Land adjacent to Navan Road, Ashtown, Dublin
1022(10) 21		15
1022(10).2h	Achar (Area) (Ha):	0.01304 130.4
	Achar (Area) (m2): Tuairisc	150.4
	(Description):	Criosaithe (Zoned)
	Contae (County):	Baile Átha Cliath (Dublin)
	Seoladh (Address):	Vacant land at Ashtown Roundabout, Ashtown,
		Dublin 15
022(12).2h	Achar (Area) (Ha):	0.03307
	Achar (Area) (m2):	330.7
	Tuairisc	
	(Description):	Criosaithe (Zoned)
	Contae (County):	Baile Átha Cliath (Dublin)
	Seoladh (Address):	Vacant land adjacent to St. Brigids GAA Club,
		Navan Road, Dublin 15
1024(2).2a	Achar (Area) (Ha):	0.01007
	Achar (Area) (m2):	100.7
	Tuairisc	Dáthan Daghtang (Assass Dag J)
	(Description):	Bóthar Rochtana (Access Road) Baile Átha Cliath (Dublin)
	Contae (County): Seoladh (Address):	Entrance to Phoenix Industrial Estate, Navan
		Road, Ashtown, Dublin 15
025(2).2a	Achar (Area) (Ha):	0.04562
(-)-24	Achar (Area) (m2):	456.2
	Tuairisc	
	(Description):	Bóthar Rochtana (Access Road)
	Contae (County):	Baile Átha Cliath (Dublin)
	Seoladh (Address):	Entrance to Phoenix Park Residential
		Development, Navan Road, Dublin 15
026(1).2d	Achar (Area) (Ha):	0.00395
	Achar (Area) (m2):	39.5
	Tuairisc	
	(Description):	Garraí Tí (House Garden)
	Contae (County):	Baile Átha Cliath (Dublin)
	Seoladh (Address):	333 Navan Road, Dublin 7, D07P2F4

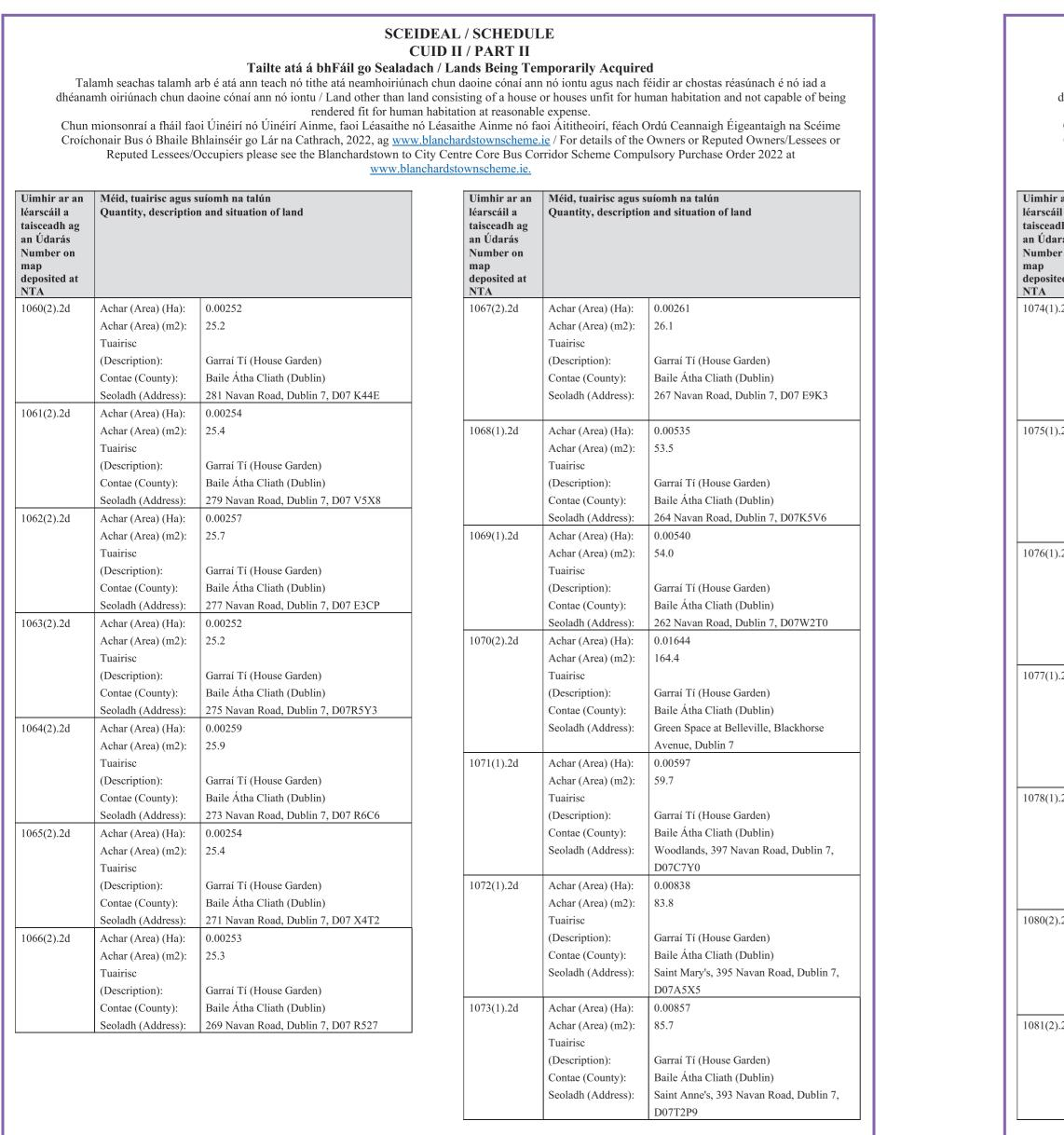
Uimhir ar an léarscáil a taisceadh ag an Údarás Number on map deposited at NTA	, , , , , , , , , , , , , , , , , , , ,	éid, tuairisc agus suíomh na talún uantity, description and situation of land				
1027(1).2d	Achar (Area) (Ha):	0.00388				
	Achar (Area) (m2):	38.8				
	Tuairisc					
	(Description):	Garraí Tí (House Garden)				
	Contae (County):	Baile Átha Cliath (Dublin)				
	Seoladh (Address):	331 Navan Road, Dublin 7, D07 X6C7				
1028(2).2d	Achar (Area) (Ha):	0.00207				
	Achar (Area) (m2):	20.7				
	Tuairisc					
	(Description):	Garraí Tí (House Garden)				
	Contae (County):	Baile Átha Cliath (Dublin)				
	Seoladh (Address):	323 Navan Road, Dublin 7, D07 V2N9				
1029(2).2d	Achar (Area) (Ha):	0.00212				
	Achar (Area) (m2):	21.2				
	Tuairisc					
	(Description):	Garraí Tí (House Garden)				
	Contae (County):	Baile Átha Cliath (Dublin)				
	Seoladh (Address):	321 Navan Road, Dublin 7, D07 X6F5				
1030(2).2d	Achar (Area) (Ha):	0.00214				
	Achar (Area) (m2):	21.4				
	Tuairisc					
	(Description):	Garraí Tí (House Garden)				
	Contae (County):	Baile Átha Cliath (Dublin)				
	Seoladh (Address):	319 Navan Road, Dublin 7, D07 Y2X2				
1031(2).2d	Achar (Area) (Ha):	0.00315				
	Achar (Area) (m2):	31.5				
	Tuairisc					
	(Description):	Garraí Tí (House Garden)				
	Contae (County):	Baile Átha Cliath (Dublin)				
1032(2).2d	Seoladh (Address): Achar (Area) (Ha):	317 Navan Road, Dublin 7, D07 DC62				
1032(2).20	Achar (Area) (Ha): Achar (Area) (m2):	0.00267 26.7				
	Tuairisc	20.7				
	(Description):	Garraí Tí (House Garden)				
	Contae (County):	Baile Átha Cliath (Dublin)				
	Seoladh (Address):	315 Navan Road, Dublin 7, D07 E4H2				
1033(2).2d	Achar (Area) (Ha):	0.00502				
1000(2).20	Achar (Area) (m2):	50.2				
	Tuairisc					
	(Description):	Garraí Tí (House Garden)				
	Contae (County):	Baile Átha Cliath (Dublin)				
	Seoladh (Address):	313 Navan Road, Dublin 7, D07 K797				



Tailte atá á bhFáil go Sealadach / Lands Being Temporarily Acquired

Talamh seachas talamh arb é atá ann teach nó tithe atá neamhoiriúnach chun daoine cónaí ann nó iontu agus nach féidir ar chostas réasúnach é nó iad a dhéanamh oiriúnach chun daoine cónaí ann nó iontu / Land other than land consisting of a house or houses unfit for human habitation and not capable of being rendered fit for human habitation at reasonable expense.

ir ar arscáil ceadh ás ber on sited at	Méid, tuairisc agus s Quantity, description	uíomh na talún 1 and situation of land	Uimhir ar an léarscáil a taisceadh ag an Údarás Number on map deposited at NTA			
(2).2d	Achar (Area) (Ha): Achar (Area) (m2):	0.00218 21.8	1	.053(2).2d	Achar (Area) (Ha): Achar (Area) (m2):	0.00214 21.4
	Tuairisc				Tuairisc	
	(Description):	Garraí Tí (House Garden)			(Description):	Garraí Tí (House Garden)
	Contae (County):	Baile Átha Cliath (Dublin)			Contae (County):	Baile Átha Cliath (Dublin)
	Seoladh (Address):	309 Navan Road, Dublin 7, D07 E0F1			Seoladh (Address):	295 Navan Road, Dublin 7, D07 XY26
(2).2d	Achar (Area) (Ha):	0.00215		054(2).2d	Achar (Area) (Ha):	0.00227
	Achar (Area) (m2): Tuairisc	21.5			Achar (Area) (m2): Tuairisc	22.7
	(Description):	Garraí Tí (House Garden)			(Description):	Garraí Tí (House Garden)
	Contae (County):	Baile Átha Cliath (Dublin)			Contae (County):	Baile Átha Cliath (Dublin)
	Seoladh (Address):	307 Navan Road, Dublin 7, D07 R5C8			Seoladh (Address):	293 Navan Road, Dublin 7, D07 Y5X4
(2).2d	Achar (Area) (Ha):	0.00217	1	055(2).2d	Achar (Area) (Ha):	0.00244
	Achar (Area) (m2): Tuairisc	21.7			Achar (Area) (m2): Tuairisc	24.4
	(Description):	Garraí Tí (House Garden)			(Description):	Garraí Tí (House Garden)
	Contae (County):	Baile Átha Cliath (Dublin)			Contae (County):	Baile Átha Cliath (Dublin)
	Seoladh (Address):	305 Navan Road, Dublin 7, D07 R9Y7			Seoladh (Address):	291 Navan Road, Dublin 7, D07 DA26
(2).2d	Achar (Area) (Ha):	0.00216	1	056(2).2d	Achar (Area) (Ha):	0.00231
	Achar (Area) (m2):	21.6			Achar (Area) (m2):	23.1
	Tuairisc				Tuairisc	
	(Description):	Garraí Tí (House Garden)			(Description):	Garraí Tí (House Garden)
	Contae (County):	Baile Átha Cliath (Dublin)			Contae (County):	Baile Átha Cliath (Dublin)
	Seoladh (Address):	303 Navan Road, Dublin 7, D07 FP78			Seoladh (Address):	289 Navan Road, Dublin 7, D07 H0F3
(2).2d	Achar (Area) (Ha):	0.00220	1	057(2).2d	Achar (Area) (Ha):	0.00270
	Achar (Area) (m2):	22.0			Achar (Area) (m2):	27.0
	Tuairisc				Tuairisc	
	(Description):	Garraí Tí (House Garden)			(Description):	Garraí Tí (House Garden)
	Contae (County):	Baile Átha Cliath (Dublin)			Contae (County):	Baile Átha Cliath (Dublin)
	Seoladh (Address):	301 Navan Road, Dublin 7, D07 XA32			Seoladh (Address):	287 Navan Road, Dublin 7, D07 P8K1
(2).2d	Achar (Area) (Ha):	0.00229	1	058(2).2d	Achar (Area) (Ha):	0.00275
	Achar (Area) (m2):	22.9			Achar (Area) (m2):	27.5
	Tuairisc				Tuairisc	
	(Description):	Garraí Tí (House Garden)			(Description):	Garraí Tí (House Garden)
	Contae (County):	Baile Átha Cliath (Dublin)			Contae (County):	Baile Átha Cliath (Dublin)
	Seoladh (Address):	299 Navan Road, Dublin 7, D07 C2P1	╡ └		Seoladh (Address):	285 Navan Road, Dublin 7, D07 X567
(2).2d	Achar (Area) (Ha):	0.00216	1	059(2).2d	Achar (Area) (Ha):	0.00279
	Achar (Area) (m2):	21.6			Achar (Area) (m2):	27.9
	Tuairise				Tuairisc	
	(Description):	Garraí Tí (House Garden)			(Description):	Garraí Tí (House Garden)
	Contae (County):	Baile Átha Cliath (Dublin)			Contae (County):	Baile Átha Cliath (Dublin)
	Seoladh (Address):	297 Navan Road, Dublin 7, D07 N8E8			Seoladh (Address):	283 Navan Road, Dublin 7, D07 K2Y2

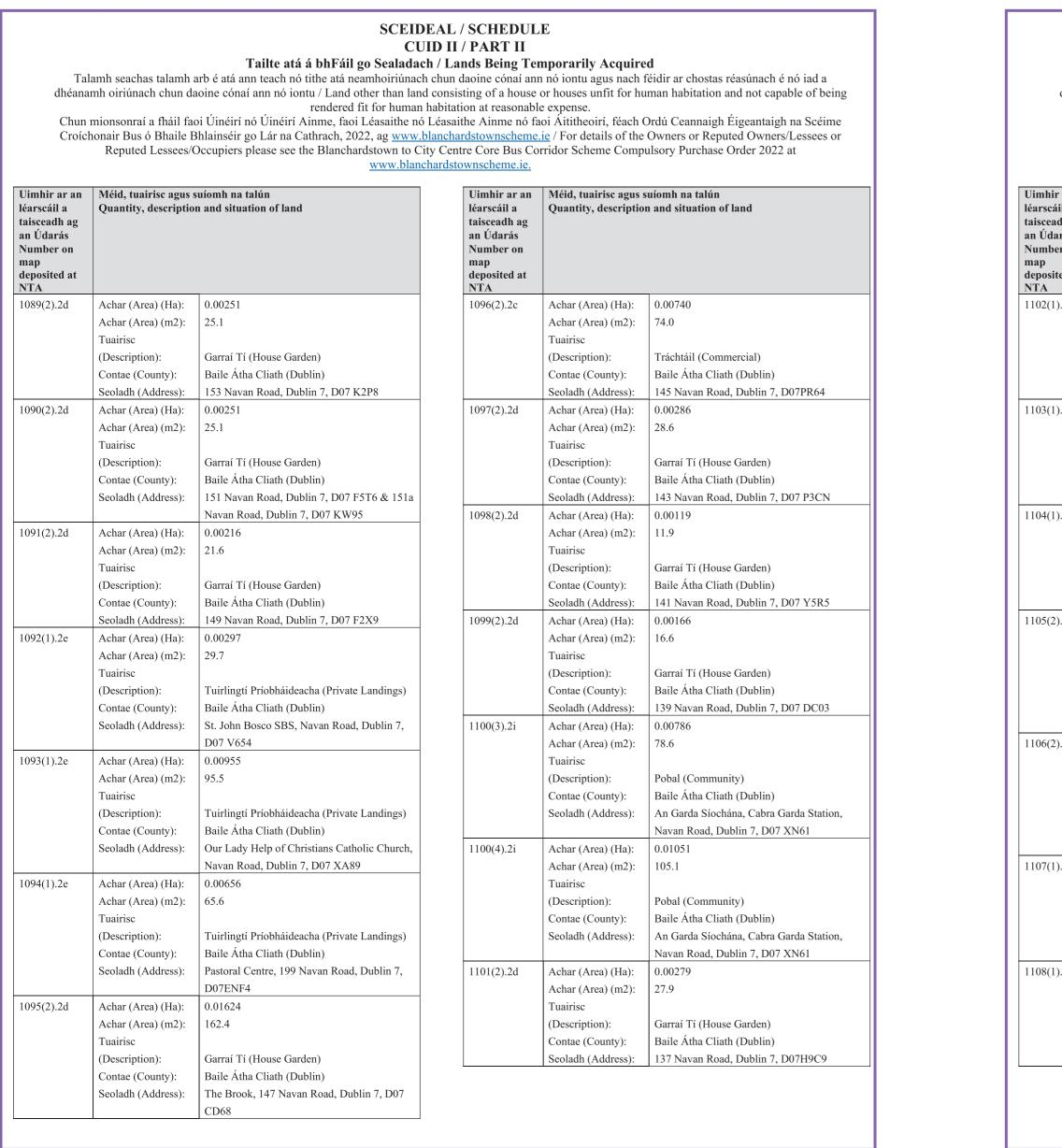


Tailte atá á bhFáil go Sealadach / Lands Being Temporarily Acquired

Talamh seachas talamh arb é atá ann teach nó tithe atá neamhoiriúnach chun daoine cónaí ann nó iontu agus nach féidir ar chostas réasúnach é nó iad a dhéanamh oiriúnach chun daoine cónaí ann nó iontu / Land other than land consisting of a house or houses unfit for human habitation and not capable of being rendered fit for human habitation at reasonable expense.

ir ar an áil a adh ag arás er on ited at	Méid, tuairisc agus suíomh na talún Quantity, description and situation of land				
l).2c	Achar (Area) (Ha): Achar (Area) (m2): Tuairisc	0.00663 66.3			
	(Description):	Tráchtáil (Commercial)			
	Contae (County):	Baile Átha Cliath (Dublin)			
	Seoladh (Address):	Leitrim Lodge, 391/391A Navan Road,			
		Dublin 7, D07P624			
l).2d	Achar (Area) (Ha):	0.01186			
	Achar (Area) (m2): Tuairisc	118.6			
	(Description):	Garraí Tí (House Garden)			
	Contae (County):	Baile Átha Cliath (Dublin)			
	Seoladh (Address):	Rosebank, 389 Navan Road, Dublin 7,			
		D07C2R8			
l).2d	Achar (Area) (Ha):	0.01224			
	Achar (Area) (m2):	122.4			
	Tuairisc				
	(Description):	Garraí Tí (House Garden)			
	Contae (County):	Baile Átha Cliath (Dublin)			
	Seoladh (Address):	Alma, 387 Navan Road, Dublin 7,			
0.01		D07A2F6			
l).2d	Achar (Area) (Ha):	0.01399			
	Achar (Area) (m2): Tuairisc	139.9			
	(Description):	Garraí Tí (House Garden)			
	Contae (County):	Baile Átha Cliath (Dublin)			
	Seoladh (Address):	Lyttleholme, 385 Navan Road, Dublin 7,			
	(1 rau 000).	D07W8W3			
l).2d	Achar (Area) (Ha):	0.01484			
-	Achar (Area) (m2):	148.4			
	Tuairisc				
	(Description):	Garraí Tí (House Garden)			
	Contae (County):	Baile Átha Cliath (Dublin)			
	Seoladh (Address):	St. Anthony's, 383 Navan Road, Dublin 7,			
		D07VNY3			
2).2d	Achar (Area) (Ha):	0.00214			
	Achar (Area) (m2):	21.4			
	Tuairisc				
	(Description):	Garraí Tí (House Garden)			
	Contae (County):	Baile Átha Cliath (Dublin)			
N 2 1	Seoladh (Address):	202 Navan Road, Dublin 7, D07 VX92			
2).2d	Achar (Area) (Ha):	0.00210			
	Achar (Area) (m2):	21.0			
	Tuairisc	Corraí Tí (House Corden)			
	(Description):	Garraí Tí (House Garden) Baile Átha Cliath (Dublin)			
	Contae (County):	200 Navan Road, Dublin 7, D07 P4A6			
	Seoladh (Address):	200 Navali Kuau, Duulili 7, D07 P4A0			

Uimhir ar an léarscáil a taisceadh ag an Údarás Number on map deposited at NTA	Méid, tuairisc agus suíomh na talún Quantity, description and situation of land					
1082(2).2c	Achar (Area) (Ha):	0.00208				
	Achar (Area) (m2):	20.8				
	Tuairisc					
	(Description):	Tráchtáil (Commercial)				
	Contae (County):	Baile Átha Cliath (Dublin)				
	Seoladh (Address):	Navan Road Chiropractic Clinic, 198 Navar Road, Dublin 7, D07 F242				
1083(2).2d	Achar (Area) (Ha):	0.01000				
	Achar (Area) (m2): Tuairisc	100.0				
	(Description):	Garraí Tí (House Garden)				
	Contae (County):	Baile Átha Cliath (Dublin)				
	Seoladh (Address):	165 Navan Road, Dublin 7, D07 NT99				
1084(2).2d	Achar (Area) (Ha):	0.01850				
	Achar (Area) (m2): Tuairisc	185.0				
	(Description):	Garraí Tí (House Garden)				
	Contae (County):	Baile Átha Cliath (Dublin)				
	Seoladh (Address):	163 Navan Road, Dublin 7, D07 C4A3				
1085(2).2d	Achar (Area) (Ha):	0.01038				
	Achar (Area) (m2): Tuairisc	103.8				
	(Description):	Garraí Tí (House Garden)				
	Contae (County):	Baile Átha Cliath (Dublin)				
	Seoladh (Address):	161 Navan Road, Dublin 7, D07 N7X8				
1086(2).2d	Achar (Area) (Ha):	0.00683				
	Achar (Area) (m2): Tuairisc	68.3				
	(Description):	Garraí Tí (House Garden)				
	Contae (County):	Baile Átha Cliath (Dublin)				
	Seoladh (Address):	159 Navan Road, Dublin 7, D07 X3T9				
1087(2).2d	Achar (Area) (Ha):	0.00504				
	Achar (Area) (m2): Tuairisc	50.4				
	(Description):	Garraí Tí (House Garden)				
	Contae (County):	Baile Átha Cliath (Dublin)				
	Seoladh (Address):	Mount Eden, 157 Navan Road, Dublin 7, D07 K8X6				
1088(2).2d	Achar (Area) (Ha):	0.00483				
	Achar (Area) (m2): Tuairisc	48.3				
	(Description):	Garraí Tí (House Garden)				
	Contae (County):	Baile Átha Cliath (Dublin)				
	Seoladh (Address):	The Haven, 155 Navan Road, Dublin 7, D07FH93				

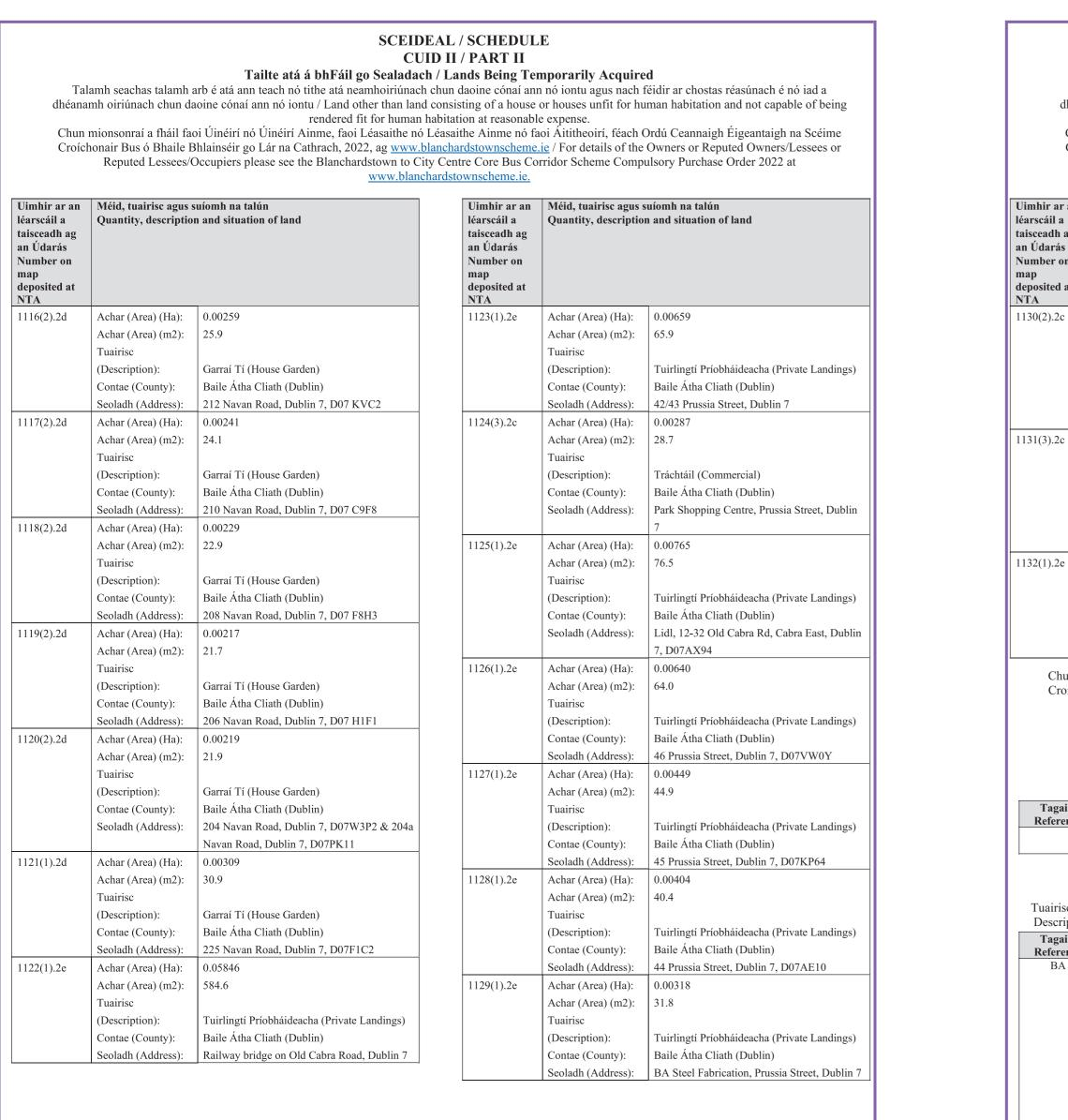


Tailte atá á bhFáil go Sealadach / Lands Being Temporarily Acquired

Talamh seachas talamh arb é atá ann teach nó tithe atá neamhoiriúnach chun daoine cónaí ann nó iontu agus nach féidir ar chostas réasúnach é nó iad a dhéanamh oiriúnach chun daoine cónaí ann nó iontu / Land other than land consisting of a house or houses unfit for human habitation and not capable of being rendered fit for human habitation at reasonable expense.

Chun mionsonraí a fháil faoi Úinéirí nó Úinéirí Ainme, faoi Léasaithe nó Léasaithe Ainme nó faoi Áititheoirí, féach Ordú Ceannaigh Éigeantaigh na Scéime Croíchonair Bus ó Bhaile Bhlainséir go Lár na Cathrach, 2022, ag www.blanchardstownscheme.ie / For details of the Owners or Reputed Owners/Lessees or Reputed Lessees/Occupiers please see the Blanchardstown to City Centre Core Bus Corridor Scheme Compulsory Purchase Order 2022 at www.blanchardstownscheme.ie.

Uimhir ar an léarscáil a taisceadh ag an Údarás Number on map deposited at NTA	Méid, tuairisc agus s Quantity, description	suíomh na talún n and situation of land	Uimhir ar an léarscáil a taisceadh ag an Údarás Number on map deposited at NTA	Méid, tuairisc agus s Quantity, description	suíomh na talún n and situation of land
1102(1).2d	Achar (Area) (Ha):	0.00365	1109(1).2d	Achar (Area) (Ha):	0.00385
	Achar (Area) (m2):	36.5		Achar (Area) (m2):	38.5
	Tuairisc			Tuairisc	
	(Description):	Garraí Tí (House Garden)		(Description):	Garraí Tí (House Garden)
	Contae (County):	Baile Átha Cliath (Dublin)		Contae (County):	Baile Átha Cliath (Dublin)
	Seoladh (Address):	124 Navan Road, Dublin 7, D07T6P1		Seoladh (Address):	Prague, 110 Navan Road, Dublin 7 D07A0W6
1103(1).2d	Achar (Area) (Ha):	0.00371	1110(1).2c	Achar (Area) (Ha):	0.00192
	Achar (Area) (m2):	37.1		Achar (Area) (m2):	19.2
	Tuairisc			Tuairisc	
	(Description):	Garraí Tí (House Garden)		(Description):	Tráchtáil (Commercial)
	Contae (County):	Baile Átha Cliath (Dublin)		Contae (County):	Baile Átha Cliath (Dublin)
1104(1) 01	Seoladh (Address):	122 Navan Road, Dublin 7, D07C2Y9	1111(2) 21	Seoladh (Address):	72 Navan Road, Dublin 7, D07RFT9
1104(1).2d	Achar (Area) (Ha):	0.00529 52.9	1111(2).2d	Achar (Area) (Ha):	0.00438
	Achar (Area) (m2): Tuairisc	52.9		Achar (Area) (m2): Tuairisc	43.8
	(Description):	Garraí Tí (House Garden)		(Description):	Garraí Tí (House Garden)
	Contae (County):	Baile Átha Cliath (Dublin)		Contae (County):	Baile Átha Cliath (Dublin)
	Seoladh (Address):	116 Navan Road, Dublin 7, D07TY8N		Seoladh (Address):	265 Navan Road, Dublin 7, D07 E7P8
1105(2).2i	Achar (Area) (Ha):	0.05413	1112(1).2c	Achar (Area) (Ha):	0.00273
1100(2):21	Achar (Area) (m2):	541.3	1112(1).20	Achar (Area) (m2):	27.3
	Tuairisc			Tuairisc	
	(Description):	Pobal (Community)		(Description):	Tráchtáil (Commercial)
	Contae (County):	Baile Átha Cliath (Dublin)		Contae (County):	Baile Átha Cliath (Dublin)
	Seoladh (Address):	Saint Joseph's School For Deaf Boys, Navan		Seoladh (Address):	263 Navan Road, Dublin 7, D07RCK4
		Road, Dublin 7 D07TH79	1113(1).2d	Achar (Area) (Ha):	0.00402
1106(2).2i	Achar (Area) (Ha):	0.02505		Achar (Area) (m2):	40.2
	Achar (Area) (m2):	250.5		Tuairisc	
	Tuairisc			(Description):	Garraí Tí (House Garden)
	(Description):	Pobal (Community)		Contae (County):	Baile Átha Cliath (Dublin)
	Contae (County):	Baile Átha Cliath (Dublin)		Seoladh (Address):	Bengore, 257 Navan Road, Dublin 7
	Seoladh (Address):	Curam Care Home, Navan Road, Dublin 7,			D07X0C2
		D07YDW4	1114(1).2d	Achar (Area) (Ha):	0.00411
1107(1).2d	Achar (Area) (Ha):	0.00588		Achar (Area) (m2):	41.1
	Achar (Area) (m2):	58.8		Tuairisc	
	Tuairisc			(Description):	Garraí Tí (House Garden)
	(Description):	Garraí Tí (House Garden)		Contae (County):	Baile Átha Cliath (Dublin)
	Contae (County):	Baile Átha Cliath (Dublin)	1115(2) 20	Seoladh (Address):	255 Navan Road, Dublin 7, D07P8H2
1100(1) 21	Seoladh (Address):	114 Navan Road, Dublin 7, D07H2V0	1115(2).2f	Achar (Area) (Ha):	0.05362
1108(1).2d	Achar (Area) (Ha):	0.00371 37.1		Achar (Area) (m2): Tuairisc	536.2
	Achar (Area) (m2): Tuairisc	57.1		(Description):	Áineas (Recreational)
	(Description):	Garraí Tí (House Garden)		Contae (County):	Baile Átha Cliath (Dublin)
	Contae (County):	Baile Átha Cliath (Dublin)		Seoladh (Address):	Belvedere College Sports Ground, Navan
	Seoladh (Address):	112 Navan Road, Dublin 7, D07N4C1			Road, Dublin 7, D07 A586
	(1441000).		<u>L</u>	<u>I</u>	



Tailte atá á bhFáil go Sealadach / Lands Being Temporarily Acquired

Talamh seachas talamh arb é atá ann teach nó tithe atá neamhoiriúnach chun daoine cónaí ann nó iontu agus nach féidir ar chostas réasúnach é nó iad a dhéanamh oiriúnach chun daoine cónaí ann nó iontu / Land other than land consisting of a house or houses unfit for human habitation and not capable of being rendered fit for human habitation at reasonable expense.

Chun mionsonraí a fháil faoi Úinéirí nó Úinéirí Ainme, faoi Léasaithe nó Léasaithe Ainme nó faoi Áititheoirí, féach Ordú Ceannaigh Éigeantaigh na Scéime Croíchonair Bus ó Bhaile Bhlainséir go Lár na Cathrach, 2022, ag www.blanchardstownscheme.ie / For details of the Owners or Reputed Owners/Lessees or Reputed Lessees/Occupiers please see the Blanchardstown to City Centre Core Bus Corridor Scheme Compulsory Purchase Order 2022 at www.blanchardstownscheme.ie.

r ar an il a dh ag arás er on ted at	Méid, tuairisc agus suíomh na talún Quantity, description and situation of land		Uimhir ar an léarscáil a taisceadh ag an Údarás Number on map deposited at NTA	Méid, tuairisc agus s Quantity, descriptio	suíomh na talún n and situation of land
).2c	Achar (Area) (Ha):	0.03664	1134(1).2e	Achar (Area) (Ha):	0.01723
	Achar (Area) (m2):	366.4		Achar (Area) (m2):	172.3
	Tuairisc			Tuairisc	
	(Description):	Tráchtáil (Commercial)		(Description):	Tuirlingtí Príobháideacha (Private Landings)
	Contae (County):	Baile Átha Cliath (Dublin)		Contae (County):	Baile Átha Cliath (Dublin)
	Seoladh (Address):	Grass verge to front of telephone exchange,		Seoladh (Address):	Luas line at Benburb Street, Queen Street and
		Navan Road, Dublin 7			Arran Quay Terrace, Dublin 7
).2c	Achar (Area) (Ha):	0.03427	1135(1).2e	Achar (Area) (Ha):	0.02879
	Achar (Area) (m2):	342.7		Achar (Area) (m2):	287.9
	Tuairisc			Tuairisc	
	(Description):	Tráchtáil (Commercial)		(Description):	Tuirlingtí Príobháideacha (Private Landings)
	Contae (County):	Baile Átha Cliath (Dublin)		Contae (County):	Baile Átha Cliath (Dublin)
	Seoladh (Address):	MSL Park Motors, Navan Road, Dublin 7,		Seoladh (Address):	Luas line at Benburb Street and Blackhall Place,
		D07H938			Dublin 7
).2e	Achar (Area) (Ha):	0.00336			
	Achar (Area) (m2):	33.6			
	Tuairisc				
	(Description):	Tuirlingtí Príobháideacha (Private Landings)			
	Contae (County):	Baile Átha Cliath (Dublin)			
	Seoladh (Address):	Áras Sláinte, Navan Road, Dublin 7, D07HR22			

Chun mionsonraí a fháil faoi Úinéirí nó Úinéirí Ainme, faoi Léasaithe nó Léasaithe Ainme nó faoi Áititheoirí, féach Ordú Ceannaigh Éigeantaigh na Scéime Croíchonair Bus ó Bhaile Bhlainséir go Lár na Cathrach, 2022, ag www.blanchardstownscheme.ie / For details of the Owners or Reputed Owners/Lessees or Reputed Lessees/Occupiers please see the Blanchardstown to City Centre Core Bus Corridor Scheme Compulsory Purchase Order 2022 at www.blanchardstownscheme.ie

SCEIDEAL / SCHEDULE CUID III (Roinn A) / PART III (Section A)

Tuairisc ar na cearta slí poiblí a mhúchfar

Description of public rights of way to be extinguished

agairt]	Fuairisc	
ference		De	escription	
		N	Í ANN DI	
		NO	NE SUCH	

SCEIDEAL / SCHEDULE CUID III (Roinn B) / PART III (Section B)

Tuairisc ar na cearta slí poiblí a shrianfar nó a gcuirfear isteach orthu ar shlí eile Description of public rights of way to be restricted or otherwise interfered with

*	
gairt	Tuairisc
erence	Description
BA	Cearta uile an tráchta feithiclí (seachas rothair cos agus rothair eile) soir agus ó dheas (ó Bhóthar Chaisleán Cnucha go hAscaill an Chiardhuibh agus Bóthar Gheata Bhaile an Ásaigh) thar an gcuid sin den cheart slí poiblí ag an acomhal idir Bóthar Chaisleán Cnucha agus Ascaill an Chiardhuibh i gContae Bhaile Átha Cliath agus idir línte BA1 agus BA2, a léirítear i ndath glas ar an tagairt léarscáile taiscthe 0005-DM-0018. All rights of vehicular traffic (except pedal cycles and other bicycles) in an eastbound and southbound direction (from Castleknock Road to Blackhorse Avenue and Ashtown Gate Road) over that section of the public right of way at the junction of Castleknock Road and Blackhorse Avenue in the County of Dublin
	and between the lines BA1 and BA2, shown coloured green on the
	deposit map reference 0005-DM-0018.

Tagairt	Tuairisc
Reference	Description
BB	Cearta uile an tráchta feithiclí (seachas rothair cos agus rothair eile) siar ó dheas (ó Bhóthar na Prúise go hAscaill Iósaif) thar an gcuid sin den cheart slí poiblí ag an acomhal idir Ascaill Iósaif agus Bóthar na Prúise i gContae Bhaile Átha Cliath agus idir línte BB1 agus BB2, a léirítear i ndath glas ar an tagairt léarscáile taiscthe 0005-DM-0032. All rights of vehicular traffic (except pedal cycles and other bicycles) in a southwest-bound direction (from Prussia Street to St. Joseph's Road) over that section of the public right of way at the junction of St Joseph's Road and Prussia Street in the County of Dublin and between the lines BB1 and BB2, shown coloured green
	on the deposit map reference 0005-DM-0032.
BC	Cearta uile an tráchta feithiclí (seachas rothair cos agus rothair eile) soir (ó Bhóthar Ráth Tó go Bóthar Loch Súilí) thar an gcuid sin den cheart slí poiblí ag an acomhal idir Bóthar Loch Súilí agus Bóthar Ráth Tó i gContae Bhaile Átha Cliath agus idir línte BC1 agus BC2, a léirítear i ndath glas ar an tagairt léarscáile taiscthe 0005-DM- 0025.
	All rights of vehicular traffic (except pedal cycles and other bicycles) in an eastbound direction (from Ratoath Road to Swilly Road) over that section of the public right of way at the junction of Swilly Road and Ratoath Road in the County of Dublin and between the lines BC1 and BC2, shown coloured green on the deposit map reference 0005-DM-0025.

Т Re

Chun mionsonraí a fháil faoi Úinéirí nó Úinéirí Ainme, faoi Léasaithe nó Léasaithe Ainme nó faoi Áititheoirí, féach Ordú Ceannaigh Éigeantaigh na Scéime Croíchonair Bus ó Bhaile Bhlainséir go Lár na Cathrach, 2022, ag www.blanchardstownscheme.ie / For details of the Owners or Reputed Owners/Lessees or Reputed Lessees/Occupiers please see the Blanchardstown to City Centre Core Bus Corridor Scheme Compulsory Purchase Order 2022 at www.blanchardstownscheme.ie.

T. . . • . 4

SCEIDEAL / SCHEDULE CUID III (Roinn B) / PART III (Section B)

Tuairisc ar na cearta slí poiblí a shrianfar nó a gcuirfear isteach orthu ar shlí eile Description of public rights of way to be restricted or otherwise interfered with

Tagairt	Tuairisc		
Reference	Description		
BD	Cearta uile an tráchta feithiclí (seachas rothair cos agus rothair eile)		
	thar an gcuid sin den cheart slí poiblí atá ag taisteal soir ar Shráid Brunswick Thuaidh i gContae Bhaile Átha Cliath agus idir línte		
	BD1 agus BD2, a léirítear i ndath glas ar an tagairt léarscáile		
	taisethe 0005-DM-0033.		
	All rights of vehicular traffic (except pedal cycles and other		
	bicycles) over that section of the public right of way travelling		
	eastbound on Brunswick Street North in the County of Dublin and		
	between the lines BD1 and BD2, shown coloured green on the deposit map reference 0005-DM-0033.		
BE	Cearta uile an tráchta feithiclí (seachas rothair cos agus rothair eile)		
DL	soir ó dheas (ó Bhóthar Charleville go dtí an Cuarbhóthar Thuaidh)		
	thar an gcuid sin den cheart slí poiblí ag an acomhal idir Bóthar		
	Charleville agus an Cuarbhóthar Thuaidh i gContae Bhaile Átha		
	Cliath agus idir línte BE1 agus BE2, a léirítear i ndath glas ar an		
	tagairt léarscáile taiscthe 0005-DM-0028. All rights of vehicular traffic (except pedal cycles and other		
	bicycles) in a southeast-bound direction (from Charleville Road to		
	North Circular Road) over that section of the public right of way at		
	the junction of Charleville Road and North Circular Road in the		
	County of Dublin and between the lines BE1 and BE2, shown		
	coloured green on the deposit map reference 0005-DM-0028.		
BF	Cearta uile an tráchta feithiclí (seachas rothair cos agus rothair eile) sigr (á Pháthar Phaila Philip go Plác Mongel) thar an gauid sin dan		
	siar (ó Bhóthar Bhaile Phib go Plás Monck) thar an gcuid sin den cheart slí poiblí ag an acomhal idir Plás Monck agus Bóthar Bhaile		
	Phib i gContae Bhaile Átha Cliath agus idir línte BF1 agus BF2, a		
	léirítear i ndath glas ar an tagairt léarscáile taiscthe 0005-DM-0029.		
	All rights of vehicular traffic (except pedal cycles and other		
	bicycles) in a westbound direction (from Phibsborough Road to		
	Monck Place) over that section of the public right of way at the		
	junction of Monck Place and Phibsborough Road in the County of Dublin and between the lines BF1 and BF2, shown coloured green		
	on the deposit map reference 0005-DM-0029.		
BG	Cearta uile an tráchta feithiclí (lena n-áirítear rothair cos agus		
	rothair eile) siar (ó Bhóthar Bhaile Phib go Baile Phib) thar an gcuid		
	sin den cheart slí poiblí ag an acomhal idir Baile Phib agus Bóthar		
	Bhaile Phib i gContae Bhaile Átha Cliath agus idir línte BG1 agus		
	BG2, a léirítear i ndath glas ar an tagairt léarscáile taiscthe 0005- DM-0029.		
	All rights of vehicular traffic (including pedal cycles and other		
	bicycles) in a westbound direction (from Phibsborough Road to		
	Phibsborough) over that section of the public right of way at the		
	junction of Phibsborough and Phibsborough Road in the County of		
	Dublin and between the lines BG1 and BG2, shown coloured green		
BH	on the deposit map reference 0005-DM-0029. Cearta uile an tráchta feithiclí (seachas rothair cos agus rothair eile)		
БΠ	soir ó thuaidh (ó Shráid Cowper go Sráid Eachroma) thar an gcuid		
	sin den cheart slí poiblí ag an acomhal idir Sráid Cowper agus Sráid		
	Eachroma i gContae Bhaile Átha Cliath agus idir línte BH1 agus		
	BH2, a léirítear i ndath glas ar an tagairt léarscáile taiscthe 0005-		
	DM-0031.		
	All rights of vehicular traffic (except pedal cycles and other higgs lap) in a parthaset bound direction (from Courser Street to		
	bicycles) in a northeast-bound direction (from Cowper Street to Aughrim Street) over that section of the public right of way at the		
	junction of Cowper Street and Aughrim Street in the County of		
	Dublin and between the lines BH1 and BH2, shown coloured green		
	on the deposit map reference 0005-DM-0031.		
BI	Cearta uile an tráchta feithiclí (seachas rothair cos agus rothair eile)		
	siar ó dheas (ó Bhóthar Áth na mBó agus Ardán Áth na mBó go		
	Bóthar Áth na mBó) thar an gcuid sin den cheart slí poiblí ag an		
	acomhal idir Bóthar Áth na mBó agus Ardán Áth na mBó i gContae Bhaile Átha Cliath agus idir línte BI1 agus BI2, a léirítear i ndath		
	glas ar an tagairt léarscáile taiscthe 0005-DM-0027.		
	All rights of vehicular traffic (except pedal cycles and other		
	bicycles) in a southwest-bound direction (from Annamoe Road and		
	Annamoe Terrace to Annamoe Road) over that section of the public		
	right of way at the junction of Annamoe Road and Annamoe		
	Terrace in the County of Dublin and between the lines BI1 and BI2,		
	shown coloured green on the deposit map reference 0005-DM-		
BJ	0027. Cearta uile an tráchta feithiclí (lena n-áirítear rothair cos agus		
D3	rothair eile) thar an gcuid sin den cheart slí poiblí ag an lána		
	pábháilte lena nasctar Sráid Eachroma agus Sráid na Prúise i		
	gContae Bhaile Átha Cliath agus idir línte BJ1 agus BJ2, a léirítear i ndath glas ar an tagairt léarscáile taiscthe 0005-DM-0032.		

Tagairt	Tuairisc
Reference	Description
	All rights of vehicular traffic (including pedal cycles and other
	bicycles) over that section of the public right of way at the paved
	laneway linking Aughrim Street and Prussia Street in the County of
	Dublin and between the lines BJ1 and BJ2, shown coloured green
DV	on the deposit map reference 0005-DM-0032.
BK	Cearta uile an tráchta feithiclí (seachas rothair cos agus rothair eile)
	siar ó thuaidh (ó Shráid an Rí Thuaidh go Lána Sheoirse) thar an
	gcuid sin den cheart slí poiblí ag an acomhal idir Sráid an Rí Thuaidh agus Lána Sheoirse i gContae Bhaile Átha Cliath agus idir
	línte BK1 agus BK2, a léirítear i ndath glas ar an tagairt léarscáile
	taiscthe 0005-DM-0033.
	All rights of vehicular traffic (except pedal cycles and other
	bicycles) in a northwest-bound direction (from King Street North to
	George's Lane) over that section of the public right of way at the
	junction of King Street North and George's Lane in the County of
	Dublin and between the lines BK1 and BK2, shown coloured green
	on the deposit map reference 0005-DM-0033.
BL	Cearta uile an tráchta feithiclí (lena n-áirítear rothair cos agus
	rothair eile) thar an gcuid sin den cheart slí poiblí ag an acomhal idir
	Bóthar na hAbhann agus an N3 i gContae Bhaile Átha Cliath agus
	idir línte BL1 agus BL2, a léirítear i ndath glas ar an tagairt
	léarscáile taiscthe 0005-DM-0011.
	All rights of vehicular traffic (including pedal cycles and other
	bicycles) over that section of the public right of way at the junction
	of River Road and the N3 in the County of Dublin and between the
	lines BL1 and BL2, shown coloured green on the deposit map
	reference 0005-DM-0011.
	SCEIDEAL / SCHEDULE
	CUID IV (Roinn A) / PART IV (Section A)
-	Tuairisc ar na cearta príobháideacha a bheidh le fáil
	Description of private rights to be acquired
Tagairt	Tuairisc
Reference	Description
CA	Na cearta príobháideacha uile laistigh den limistéar atá scáthaithe i
	ndath oráiste agus ar a bhfuil an lipéad 'CA' ar an tagairt léarscáile
	taiscthe 0005-DM-0005 a bhaineann le tagairt plásáin 1001(1).1a,
	mar a thuairiscítear i gCuid I den Sceideal.
	All private rights within the area shaded orange and labelled 'CA'
	on the deposit map reference 0005-DM-0005 associated with plot
	reference 1001(1).1a as described in Part I of the Schedule.

Tuoirie

Tagairt	Tuairisc		
Reference			
	Description		
CA	Na cearta príobháideacha uile laistigh den limistéar atá scáthaithe i		
	ndath oráiste agus ar a bhfuil an lipéad 'CA' ar an tagairt léarscáile		
	taiscthe 0005-DM-0005 a bhaineann le tagairt plásáin 1001(1).1a,		
	mar a thuairiscítear i gCuid I den Sceideal.		
	All private rights within the area shaded orange and labelled 'CA'		
	on the deposit map reference 0005-DM-0005 associated with plot		
	reference 1001(1).1a as described in Part I of the Schedule.		
CB	Na cearta príobháideacha uile laistigh den limistéar atá scáthaithe i		
	ndath oráiste agus ar a bhfuil an lipéad 'CB' ar an tagairt léarscáile		
	taiscthe 0005-DM-0005 a bhaineann le tagairt plásáin 1004(13).1c,		
	mar a thuairiscítear i gCuid I den Sceideal.		
	All private rights within the area shaded orange and labelled 'CB'		
	on the deposit map reference 0005-DM-0005 associated with plot		
	reference 1004(13).1c as described in Part I of the Schedule.		
CC	Na cearta príobháideacha uile laistigh den limistéar atá scáthaithe i		
	ndath oráiste agus ar a bhfuil an lipéad 'CC' ar an tagairt léarscáile		
	taiscthe 0005-DM-0015 a bhaineann le tagairt plásáin 1023(1).1a,		
	mar a thuairiscítear i gCuid I den Sceideal.		
	All private rights within the area shaded orange and labelled 'CC'		
	on the deposit map reference 0005-DM-0015 associated with plot		
	reference 1023(1).1a as described in Part I of the Schedule.		
CD	Na cearta príobháideacha uile laistigh den limistéar atá scáthaithe i		
	ndath oráiste agus ar a bhfuil an lipéad 'CD' ar an tagairt léarscáile		
	taiscthe 0005-DM-0017 a bhaineann le tagairt plásáin 1025(1).1a,		
	mar a thuairiscítear i gCuid I den Sceideal.		
	All private rights within the area shaded orange and labelled 'CD'		
	on the deposit map reference 0005-DM-0017 associated with plot		
	reference 1025(1).1a as described in Part I of the Schedule.		
CE	Na cearta príobháideacha uile laistigh den limistéar atá scáthaithe i		
	ndath oráiste agus ar a bhfuil an lipéad 'CE' ar an tagairt léarscáile		
	taiscthe 0005-DM-0021 a bhaineann le tagairt plásáin 1112(1).2c,		
	mar a thuairiscítear i gCuid II den Sceideal.		
	All private rights within the area shaded orange and labelled 'CE'		
	on the deposit map reference 0005-DM-0021 associated with plot		
	reference 1112(1).2c as described in Part II of the Schedule.		
CF	Na cearta príobháideacha uile laistigh den limistéar atá scáthaithe i		
	ndath oráiste agus ar a bhfuil an lipéad 'CF' ar an tagairt léarscáile		
	taiscthe 0005-DM-0023 a bhaineann le tagairt plásáin 1088(1).1d,		
	mar a thuairiscítear i gCuid I den Sceideal.		
	All private rights within the area shaded orange and labelled 'CF' on		
	the deposit map reference 0005-DM-0023 associated with plot		
	reference 1088(1).1d as described in Part I of the Schedule.		

Chun mionsonraí a fháil faoi Úinéirí nó Úinéirí Ainme, faoi Léasaithe nó Léasaithe Ainme nó faoi Áititheoirí, féach Ordú Ceannaigh Éigeantaigh na Scéime Croíchonair Bus ó Bhaile Bhlainséir go Lár na Cathrach, 2022, ag www.blanchardstownscheme.ie / For details of the Owners or Reputed Owners/Lessees or Reputed Lessees/Occupiers please see the Blanchardstown to City Centre Core Bus Corridor Scheme Compulsory Purchase Order 2022 at www.blanchardstownscheme.ie.

SCEIDEAL / SCHEDULE		Tagairt	Tuairisc
CUID IV (Roinn A) / PART IV (Section A)		Reference	Description
Tuairisc ar na cearta príobháideacha a bheidh le fáil		EF	Na cearta príobháideacha uile laistigh den limistéar atá scáthaithe i
Description of private rights to be acquired			ndath gorm agus ar a bhfuil an lipéad 'EF' ar an tagairt léarscáile
Tagairt	Tuairisc		taiscthe 0005-DM-0023 a bhaineann le tagairt plásáin 1088(2).2d,
Reference	Description		mar a thuairiscítear i gCuid II den Sceideal
	F		All private rights within the area shaded blue and labelled 'EF' on the densait men reference 0005 DM 0022 acception with plat
CG	Na cearta príobháideacha uile laistigh den limistéar atá scáthaithe i		the deposit map reference 0005-DM-0023 associated with plot reference 1088(2).2d as described in Part II of the Schedule.
	ndath oráiste agus ar a bhfuil an lipéad 'CG' ar an tagairt léarscáile	EG	Na cearta príobháideacha uile laistigh den limistéar atá scáthaithe i
	taiscthe 0005-DM-0023 a bhaineann le tagairt plásáin 1090(1).1d,	EG	ndath gorm agus ar a bhfuil an lipéad 'EG' ar an tagairt léarscáile
	mar a thuairiscítear i gCuid I den Sceideal.		taiscthe 0005-DM-0025 a bhaineann le tagairt plásáin 1132(1).2e,
	All private rights within the area shaded orange and labelled 'CG'		mar a thuairiscítear i gCuid II den Sceideal
	on the deposit map reference 0005-DM-0023 associated with plot		All private rights within the area shaded blue and labelled 'EG' on
	reference 1090(1).1d as described in Part I of the Schedule.		the deposit map reference 0005-DM-0025 associated with plot
			reference 1132(1).2e as described in Part II of the Schedule.
SCEIDEAL / SCHEDULE		EH	Na cearta príobháideacha uile laistigh den limistéar atá scáthaithe i
CUID IV (Roinn B) / PART IV (Section B)			ndath gorm agus ar a bhfuil an lipéad 'EH' ar an tagairt léarscáile
Tuairisc ar na cearta príobháideacha a shrianfar nó a gcuirfear isteach orthu a		ır	taiscthe 0005-DM-0026 a bhaineann le tagairt plásáin 1122(1).2e,
shlí eile			mar a thuairiscítear i gCuid II den Sceideal
Description of private rights to be restricted or otherwise interfered with			All private rights within the area shaded blue and labelled 'EH' on
Tagairt Tuairisc			the deposit map reference 0005-DM-0026 associated with plot
Reference	Description	EI	reference 1122(1).2e as described in Part II of the Schedule. Na cearta príobháideacha uile laistigh den limistéar atá scáthaithe i
	- ···· r ····	EI	ndath gorm agus ar a bhfuil an lipéad 'El' ar an tagairt léarscáile
DA	Na cearta príobháideacha uile laistigh den limistéar atá scáthaithe i		taiscthe 0005-DM-0030 a bhaineann le tagairt plásáin 1129(1).2e,
	ndath bándearg agus ar a bhfuil an lipéad 'DA' ar an tagairt		mar a thuairiscítear i gCuid II den Sceideal
	léarscáile taiscthe 0005-DM-0024 a bhaineann le tagairt plásáin		All private rights within the area shaded blue and labelled 'EI' on
	1110(1).2c, mar a thuairiscítear i gCuid II den Sceideal.		the deposit map reference 0005-DM-0030 associated with plot
	All rights of vehicular traffic (including pedal cycles and other		reference 1129(1).2e as described in Part II of the Schedule.
	bicycles) within the area shaded pink and labelled 'DA' on the	<u>.</u>	· · · ·
	deposit map reference 0005-DM-0024 associated with plot		
	reference 1110(1).2c as described in Part II of the Schedule.		

SCEIDEAL / SCHEDULE CUID IV (Roinn C) / PART IV (Section C)

Tuairisc ar na cearta príobháideacha a shrianfar nó a gcuirfear isteach orthu ar shlí eile go sealadach

Description of private rights to be temporarily restricted or otherwise

interfered with				
agairt	Tuairisc			
eference	Description			
EA	Na cearta príobháideacha uile laistigh den limistéar atá scáthaithe i ndath gorm agus ar a bhfuil an lipéad 'EA' ar an tagairt léarscáile taiscthe 0005-DM-0005 a bhaineann le tagairt plásáin 1004(14).2c, mar a thuairiscítear i gCuid II den Sceideal All private rights within the area shaded blue and labelled 'EA' on the deposit map reference 0005-DM-0005 associated with plot reference 1004(14).2c as described in Part II of the Schedule.			
EB	Na cearta príobháideacha uile laistigh den limistéar atá scáthaithe i ndath gorm agus ar a bhfuil an lipéad 'EB' ar an tagairt léarscáile taiscthe 0005-DM-0010 a bhaineann le tagairt plásáin 1010(5).2f, mar a thuairiscítear i gCuid II den Sceideal All private rights within the area shaded blue and labelled 'EB' on the deposit map reference 0005-DM-0010 associated with plot reference 1010(5).2f as described in Part II of the Schedule.			
EC	Na cearta príobháideacha uile laistigh den limistéar atá scáthaithe i ndath gorm agus ar a bhfuil an lipéad 'EC' ar an tagairt léarscáile taiscthe 0005-DM-0017 a bhaineann le tagairt plásáin 1025(2).2a, mar a thuairiscítear i gCuid II den Sceideal All private rights within the area shaded blue and labelled 'EC' on the deposit map reference 0005-DM-0017 associated with plot reference 1025(2).2a as described in Part II of the Schedule.			
ED	Na cearta príobháideacha uile laistigh den limistéar atá scáthaithe i ndath gorm agus ar a bhfuil an lipéad 'ED' ar an tagairt léarscáile taiscthe 0005-DM-0020 a bhaineann le tagairt plásáin 1044(2).2e, mar a thuairiscítear i gCuid II den Sceideal All private rights within the area shaded blue and labelled 'ED' on the deposit map reference 0005-DM-0020 associated with plot reference 1044(2).2e as described in Part II of the Schedule.			
EE	Na cearta príobháideacha uile laistigh den limistéar atá scáthaithe i ndath gorm agus ar a bhfuil an lipéad 'EE' ar an tagairt léarscáile taiscthe 0005-DM-0020 a bhaineann le tagairt plásáin 1044(3).2e, mar a thuairiscítear i gCuid II den Sceideal All private rights within the area shaded blue and labelled 'EE' on the deposit map reference 0005-DM-0020 associated with plot reference 1044(3).2e as described in Part II of the Schedule.			